


# Transportation Improvement Program (TIP) Fiscal Year 2024 to 2027

Approved by the MPO Policy Board May 24, 2023 Last Amended March 26, 2024



## **Table of Contents**

Table of Contents	2
TIP Activity	3
Resource Document	5
TIP User's Guide: Understanding the TIP format	17
Glossary of Terms	17
TIP Financial Information	19
Table C: CAMPO Federal Funding Categories Fiscal Constraint by Year (Hwy 2021-2024)	23
Interstate Projects	25
Primary Projects	25
Secondary Projects	25
Urban Projects	26
Project Groupings	27
Rail Projects	29
CAT Summary	30
TJPDC Summary	37
Rail Summary	
JAUNT Summary	
Appendix A. Projects by Grouping	43
Appendix B. Transit Asset Management	51
Appendix C. Self-Certification Statement	53

## **TIP Activity**

Approved by the MPO Policy Board on 05/24/2023

## Amendments

Amendment #	Date	Notes
1	August 2023	Rail. UPC: 124309/120532 Virginia State-Supported Amtrak Operations. Operational expenses for two trains.
2	January 2024	Transit. CAT0003 Replacement – Rolling Stock. Updated 2024 funding amounts based on actual allocations, reduced FY2026 funding amount based on planned replacement schedule, and added projected funding amounts for FY2027.
3	January 2024	Transit. CAT0021 Capital Facilities Renovations. New project added to TIP for capital improvements at the operations annex and for the administrative offices.
4	January 2024	TJPDC. TJPDC1 Mobility Management. New project added to TIP for the development and launch of a regional ride referral service for seniors and individuals with disabilities.
5	January 2024	Transit. JNT0001 Operating Assistance. Removing all Jaunt projects from the TIP since they are not direct recipients of federal funding in the urbanized area.
6	January 2024	Transit. JNT0002 Replacement Rolling Stock. Removing all Jaunt projects from the TIP since they are not direct recipients of federal funding in the urbanized area.
7	January 2024	Transit. JNT0006 ADP Hardware. Removing all Jaunt projects from the TIP since they are not direct recipients of federal funding in the urbanized area.
8	January 2024	Transit. JNT0009 ADP Software. Removing all Jaunt projects from the TIP since they are not direct recipients of federal funding in the urbanized area.
9	January 2024	Transit. JNT0012 Rehab Renovation Facility. Removing all Jaunt projects from the TIP since they are not direct recipients of federal funding in the urbanized area.
10	January 2024	Transit. JNT0013 Spare Parts/ACM Items. Removing all Jaunt projects from the TIP since they are not direct recipients of federal funding in the urbanized area.
11	January 2024	Transit. JNT0015 Support Vehicles. Removing all Jaunt projects from the TIP since they are not direct recipients of federal funding in the urbanized area.

This page TBD

#### Adjustments

Adjustment #	Date	Notes	
1	January 2024	Transit. CAT0001 Operating Assistance. Block was modified to include the 5307 funding that CAT passes through to Jaunt as the sub-recipient operating CAT's paratransit services within the urbanized area.	
2	January 2024	Transit. CAT0002 Expansion – Rolling Stock. This block was modified to update the FY2024 amounts based on actual funding allocations and increase the amounts anticipated in FY26 based on agency funding requests.	
3	January 2024	Transit. CAT0009 Purchase Support Vehicles. This block was modified to update the FY2024 amounts based on actual funding allocations.	
4	April 2024	Rail. UPC: 124309/120532. Removing the TIP box that was added as Amendment 1 and replacing with two separate TIP boxes that show the statewide funding allocations for each UPC project, indicated as Amendments 13 & 14.	
5	April 2024	Rail. UPC: 120532. Intercity Rail Service Expansion. The rail capacity improvements include network fluidity improvements between Manassas and Roanoke.	
6	April 2024	Rail. UPC: 124309. Transforming Rail in Virginia. Will support intercity rail service improvements and expansion between Roanoke and Washington, DC, Richmond, Newport News, and Norfolk, and extend Amtrak service from Roanoke to the New River Valley.	

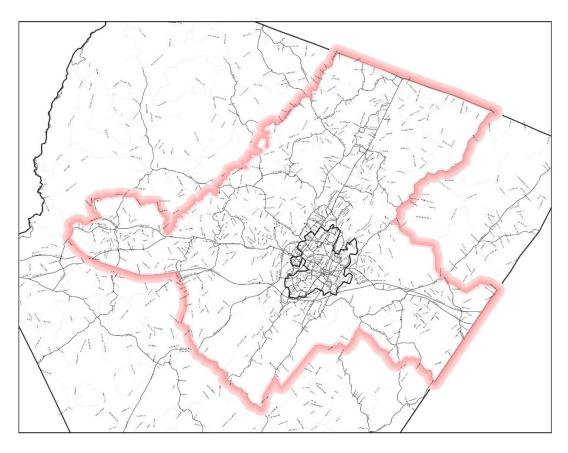
This page TBD

#### **Purpose of this Document**

The Charlottesville-Albemarle Transportation Improvement Program (TIP) is a document used to schedule spending of federal transportation funds within the metropolitan region in coordination with significant state and local funds for the federal fiscal years 2024 through 2027. It also demonstrates how these projects comply with federal planning regulations. The TIP is a product of the Charlottesville-Albemarle Metropolitan Planning Organization (MPO) in compliance with federal requirements.

## Introduction to the Charlottesville/Albemarle Metropolitan Planning Organization (MPO)

The Charlottesville-Albemarle Metropolitan Planning Organization is the forum for continued, cooperative and comprehensive transportation decision-making among Charlottesville, Albemarle, state, and federal officials. Federal law (23 CFR Part 450) requires urbanized areas in the United States with populations greater than 50,000 persons to establish an MPO to coordinate transportation planning. The boundary of the Charlottesville-Albemarle MPO includes the City of Charlottesville and the adjacent urbanized areas of Albemarle County (the rural areas of Albemarle County are outside the MPO boundary, as is illustrated on the map below).



The MPO considers long-range regional projects and combines public input, technical data, and agency collaboration to develop forward-thinking solutions to transportation related challenges.

The MPO is responsible for carrying out a continuous, cooperative, and comprehensive transportation planning process. This process includes reviewing transportation projects and preparing studies and plans.

The Charlottesville-Albemarle MPO is governed by the MPO Policy Board and staffed by the Thomas Jefferson Planning District Commission (TJPDC). MPO Policy Board membership consists of 13 representatives from the following organizations:

Voting Member Organizations (5)	<ul><li>(2) Albemarle County Board of Supervisors</li><li>(2) Charlottesville City Council</li><li>(1) Va. Dept. of Transportation (VDOT)</li></ul>
Nonvoting Member Organizations (8)	Charlottesville Area Transit (CAT) Citizens Transportation Advisory Committee (CTAC) Federal Transit Administration (FTA) Federal Highway Administration (FHWA) Jaunt Thomas Jefferson Planning District Commission (TJPDC) UVA Office of the Architect Va. Dept. of Rail and Public Transportation (DRPT)

Two committees support the MPO Policy Board: The MPO Technical Committee and a Citizens Transportation Advisory Committee (CTAC).

The MPO Technical Committee includes representatives from the following organizations:

- City of Charlottesville
- Albemarle County
- University of Virginia
- Virginia Department of Transportation (VDOT)
- Department of Rail and Public Transportation (VRPT)
- Charlottesville Area Transit
- Jaunt
- Federal Transit Administration (FTA)
- Federal Highway Administration (FHWA)
- Federal Aviation Administration (FAA)

The Citizens Transportation Advisory Committee (CTAC) includes 13 citizen representatives. Albemarle County and the City of Charlottesville each appoint five members, and the MPO Policy Board appoints three members.

#### Introduction to Transportation Improvement Program (TIP)

#### What is a TIP?

The Charlottesville-Albemarle MPO Transportation Improvement Program (TIP) is a prioritized listing/program of transportation projects covering a period of four years that is developed and

formally adopted by an MPO as part of the metropolitan transportation planning process, consistent with the metropolitan transportation plan, and required for projects to be eligible for funding under title 23 U.S.C. and title 49 U.S.C. Chapter 53. It represents projects from the most recently adopted Long Range Transportation Plan, the 2045 LRTP. The fiscal year for the FY2024-2027 TIP begins on October 1, 2022 and is applicable until September 30, 2026. The Federal Highway Administration (FHWA) is a primary sponsor for many of the highway projects listed in the TIP.

Activities listed for Charlottesville Area Transit (CAT) and Jaunt are projects and programs expected to obligate federal funds over the coming four-year period. The primary sponsor of funding for these activities is the Federal Transit Administration (FTA).

#### The Purpose of the TIP

The TIP:

- Prioritizes transportation projects expected to be implemented during a four-year period, and describes the schedule for obligating federal funds.
- Contains a financial plan for all modes of transportation including roadways and transit capital and operating costs.
- Serves as a tool for monitoring progress in implementing the MPO's long range transportation plan.
- Is incorporated into the State Transportation Improvement Program (STIP), for its submission to FHWA, FTA, and the Environmental Protection Agency (EPA) for approval.
- Includes state and locally funded regionally significant transportation projects to provide a comprehensive view of transportation projects in the Charlottesville-Albemarle area.
- Includes regionally significant unfunded, visioning transportation projects that are significant to the region's transportation network improvement strategies.

#### **Selecting Projects for the TIP**

The FHWA tracks all federally funded projects in the Statewide Transportation Improvement Program (STIP), which incorporates each MPO TIP by reference, in total and without change. The STIP includes all transportation projects in the state of Virginia that are scheduled to receive federal funding over a four-year interval and must first be included in the Six Year Improvement Program (SYIP), developed by VDOT, in cooperation with local governments.

The SYIP is updated biennially and includes a listing of projects, their descriptions, funding sources, and cost estimates. The Commonwealth Transportation Board (CTB) approves the SYIP for the upcoming six-year period by June 30 of every other year.

All projects which appear in the SYIP and require federal approval are included in the TIP; state and locally funded projects are not included in the TIP, unless deemed regionally significant. The schedule and cost estimate for each phase of a project, as well as phase allocation and obligation information per project, can be found in the currently adopted VDOT SYIP, and is available at <u>http://www.virginiadot.org/projects/syp-default.asp</u>. Some projects in the TIP are not shown as individual projects. Rather, they are grouped together and shown as a single line item in the TIP. This single line-item represents a grouping of projects with similar funding categories, and displays a cumulative sum of obligations rather than obligations per project.

#### **Transportation Goals and Priorities**

The Charlottesville-Albemarle MPO has long-standing transportation goals and priorities that are defined in the regional long-range transportation plan. As required under federal regulations, the long range transportation plan is a listing of the most important projects for the MPO area over the next 20 years. Due to budget constraints, the 2045 LRTP focuses on a practical set of improvements that maximizes the effectiveness of existing transportation investments.

#### **Primary Goal and Major Factors**

The overarching regional transportation system goal is to create a balanced, multimodal transportation network, by 1) improving connections throughout the region; 2) improving mobility within neighborhoods, towns, and counties; and 3) making transportation choices that help foster livable communities. Several major objectives have been identified to help the MPO achieve these goals:

- Completion of a well-connected multi-modal networks with better connections within and between neighborhoods.
- Re-engineered intersection and corridor design to improve operational efficiency and safety.
- Fast, frequent, dependable transit service with seamless connections throughout the region.
- Well-executed design details for pedestrian-friendly streets, bike lanes and trails, transit stops, safer intersections, and pedestrian crossings.

All of these elements will also help complete the transit "customer delivery system" needed for efficient, cost-effective transit operations. By building new critical facilities and re-engineering existing roadways, overall system operations and safety will be improved.

The regional dynamics of interconnected roadway networks; coordinated transit systems such as Jaunt, CAT, UTS, and Park and Ride lots; varied commuting patterns; and regional destinations for shopping and recreation point to the need for a coordinated, multi-modal regional transportation plan. This plan must be effectively implemented if the region is to continue to flourish and grow in keeping with the quality of life we currently enjoy. Because the majority of local roadway construction is actually funded privately by developers building new subdivision streets, significant progress can be made through better planning and project coordination. By encouraging more interconnections between new developments, coupled with lower-speed and safer roadway design, a major portion of the roadway network can be completed with private funds. With careful planning, public funding can be maximized by "connecting the dots" between developments.

#### Specific Emphasis

A better-connected muti-modal network will help relieve traffic congestion along heavily used corridors, and reduce congestion at major bottlenecks and intersections. These systems will also provide for many safety improvements to the overall transportation network, allowing

people to access nearby destinations on smaller-scale, pedestrian-, bike-, and transit-friendly roadways.

While a major focus is expedited project implementation, several new roadways and improvement projects are completed or underway to provide better multi-modal connections and through movements. Some roadways require minor and/or spot improvements, widening, realignments, widened shoulders, or expanded lanes. These projects will improve safety and capacity.

To provide residents and businesses with safe, efficient and truly usable transportation options, the MPO Long Range Plan includes significant emphasis on bike, pedestrian and transit projects. Strategies include a focus on improvements around existing villages, coupled with better connections between neighborhoods, schools, and town centers. Other improvements for pedestrian safety can be made that do not require capital funding and include enhanced enforcement of safety laws.

#### Getting Involved in the MPO and the TIP Development

#### **MPO Area Meetings**

All meetings for the MPO Policy Board and the two other MPO committees are open to the public. Time is reserved at the start and finish of each meeting for comment from members of the public. All meetings are held at the TJPDC Office's Water Street Center, 407 E. Water St., Charlottesville, VA 22902. For more information about the MPO and its committees, please visit http://campo.tjpdc.org/.

#### **TIP Development**

The MPO encourages public involvement in the TIP process. Time is also allotted for public comment concerning the SYIP at the Spring public hearings and the Fall public meetings. For more information about MPO Public Hearings, please visit <a href="http://campo.tjpdc.org/committees/">http://campo.tjpdc.org/committees/</a>.

For more information about the CTB, please visit <a href="http://www.ctb.virginia.gov/Formore">http://www.ctb.virginia.gov/Formore</a> information about the Six Year Improvement Program (SYIP), please visit <a href="https://www.virginiadot.org/projects/syip/virginia's\_transportation\_funding.asp">https://www.ctb.virginia.gov/Formore</a> information about the Six Year Improvement Program (SYIP), please visit <a href="https://www.virginiadot.org/projects/syip/virginia's\_transportation\_funding.asp">https://www.ctb.virginia.gov/Formore</a> information about the Six Year Improvement Program (SYIP), please visit

#### **Performance Based Planning and Programming**

Performance Based Planning and Programming requirements for transportation planning are laid out in the Moving Ahead for Progress in the 21<sup>st</sup> century (MAP-21), enacted in 2012 and reinforced in the 2015 FAST Act, which calls for states and MPOs to adopt performance measures. Each MPO adopts a set of performance measures, in coordination with the Virginia Department of Transportation (VDOT) and the Virginia Department of Rail and Public Transit (DRPT), and these measures are used to help in the prioritization of TIP and Long-Range Transportation Plan projects.

Rollout of performance measures is ongoing. The MPO has been coordinating with VDOT and DRPT to adopt performance measures and targets as they become available. Once the initial

performance measures and targets are adopted, the MPO will continue to monitor and report progress at required intervals set forth in State and Federal guidance. To date the MPO has formally adopted the following adjusted performance measures and targets.

#### **VDOT Adopted Measures**

#### 1. Safety Performance Measures

In accordance with the requirements of MAP-21 and the FAST Act, Virginia has established safety performance objectives as published in Virginia's 2017 - 2021Strategic Highway Safety Plan (SHSP) and, starting in 2017, annual targets in the Highway Safety Improvement Program (HSIP) Annual Report. The SHSP performance measure objectives are indicated in Table 1 below. In Fiscal Year 2021, the performance measures were updated by CA-MPO to match the sate's performance measures as illustrated in Table 2.

There are five measures that make up the safety category. These measures include the number of fatalities, fatality rate, the number of serious injuries, serious injury rate, and the number of crashes involving bike/ped. The MPO has adopted the state-wide Safety Targets for the five measures. For safety performance measures 1, 2, and 3, annual targets were developed collaboratively by the MPO, Department of Motor Vehicles (DMV) Highway Safety Office (HSO) and VDOT HSIP staff. The DMV HSO also includes these measures in their Highway Safety Plan submitted to the National Highway Traffic Safety Administration (NHTSA) every June.

The Commonwealth Transportation Board approves all five annual targets and VDOT includes these in the HSIP Annual Report submitted to FHWA every August. Within 180 days of VDOT's annual report submission to FHWA, The MPO has adopted the Statewide targets for 2022 and adopted regionally-specific targets in 2023 as shown in the tables listed below. The MPO will assess and update these targets annually.

Performance Measure	Five-year average annual reduction
Number of Fatalities	9
Rate of Fatalities per 100 Million Vehicle Miles Traveled	0.939
Number of Serious Injuries	127
Rate Serious Injury Million Miles Vehicle Miles Traveled	13.295
Number of Non-Motorized Fatalities & Serious Injuries	14

Table 1: 2022 SHSP Safety Performance Objectives

Table 2: 2023 SHSP Safety Performance Objectives

Performance Measure	Five-year average annual reduction
Number of Fatalities	9
Rate of Fatalities per 100 Million Vehicle Miles Traveled	0.76
Number of Serious Injuries	108
Rate Serious Injury Million Miles Vehicle Miles Traveled	9.204
Number of Non-Motorized Fatalities & Serious Injuries	13

#### 2. Pavement and Bridge Condition (PM2)

There are three measures that make up the pavement and bridge condition category. These measures include; the percentage of pavement in good condition (interstate), percentage of pavement in good condition (non-interstate National Highway System), percentage of pavement in poor condition (non-interstate National Highway System), percentage of deck area of bridges in good condition (National Highway System), and the percentage of deck area of bridges in poor condition (National Highway System).

The MPO has reviewed the state targets and the predicted trends for the MPO area and adopted the state targets for Fiscal Year 2023 (table 4).

Performance Measure	Scope	MPO 2021 Baseline	Adopted 4-Year Target
% Pavement in Good Condition	Interstate	73.50%	45%
% Pavement in Poor Condition	Interstate	0%	3%
% Pavement in Good Condition	NHS (non Interstate)	28.70%	25%
%Pavement in Poor Condition	NHS (non Interstate)	0.10%	5%
% of Bridge Deck Area in Good Condition	NHS (All)	10.80%	25.1%
% of Bridge Deck Area in Poor Condition	NHS (All)	7.80%	3.6%

 Table 4: PM2 Targets for MPO and Virginia in 2023

#### 3. System Performance (PM3)

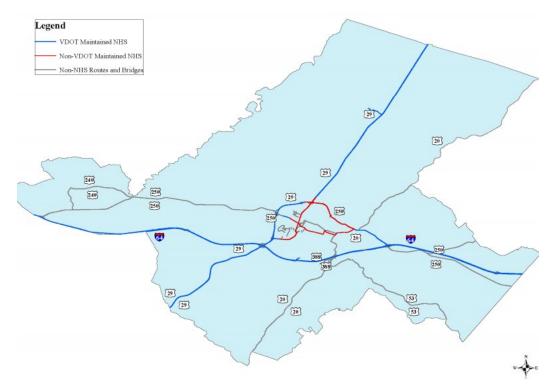
There are three measures that apply to the MPO in the System Performance category. These measures include; the percentage of person-miles traveled that are reliable (Interstates), Percentage of person-miles traveled that are reliable (National Highway System non-interstates), and truck travel times reliability index (Interstates).

The MPO has reviewed the state targets and the predicted trends for the MPO area and adopted the state targets for Fiscal Year 2021 (table 5).

T.L	D	) T		X7
I able 5:	<b>Proposed PM</b>	5 Largets for	<b>MPU and</b>	Virginia

Performance Measure	Scope	MPO 2021 Baseline	Adopted 4-year Targets
% Person-miles traveled that are reliable	Interstate	100%	85%
% Person-miles traveled that are reliable	NHS (Non Interstate)	90.70%	88.00%
Truck travel time reliability index	NHS (All)	1.15	1.64

#### CA-MPO Interstates and National Highway System Roadways



#### **DRPT Adopted Measures**

The Public Transportation Agency Safety Plan (PTASP) final rule (49 C.F.R. Part 673) intends to improve public transportation safety by guiding transit agencies to more effectively and proactively manage safety risks in their systems. It requires certain recipients and subrecipients of Federal Transit Administration (FTA) grants that operate public transportation to develop and implement safety plans that, establish processes and procedures to support the implementation of Safety Management Systems (SMS). Agencies are required to fulfill this requirement through an individual or group plan. The PTASP rule provides two tiers of requirements for transit agencies based on size and operating characteristics:

- A Tier I agency operates rail, OR has 101 vehicles or more all fixed route modes, OR has 101 vehicles or more in one non-fixed route mode.
- A Tier II agency is a subrecipient of FTA 5311 funds, OR is an American Indian Tribe, OR has 100 or less vehicles across all fixed route modes, OR has 100 vehicles or less in one non-fixed route **Tier II** The Department of Rail and Public Transportation (DRPT) is the sponsor for the Statewide Tier II Group PTASP Plan.

The Charlottesville Albemarle Metropolitan Planning Organization (CA-MPO) programs federal transportation funds for Charlottesville Area Transit (CAT) and Jaunt. Charlottesville Area Transit and Jaunt are both Tier II agencies participating in the DRPT sponsored group PTASP Plan.

The CA-MPO has adopted the Tier II PTASP into its TIP by reference and integrated the goals measures and targets described in the 2022 Commonwealth of Virginia Tier II Group Transit Asset Management Plan, October 1, 2022 into the MPO's planning and programming process. Specific targets for the Tier II Group PTASP Plan are displayed in the tables below. CAT contracts with Jaunt to provide paratransit service for its fixed routes. Table 6 contains CAT's fixed route service and the paratransit numbers are for Jaunt's paratransit service provided to CAT. Table 7 is for fixed route commuter service provided by Jaunt like the Buckingham route and the 29 express.

 Table 6: Charlottesville Area Transit PTASP Performance Targets by Mode:

	Targets by Mode		
Performance Measures	Fixed Route	Paratransit/ Demand Response	
Fatalities (total number of reportable fatalities per year)	0	0	
Fatalities (rate per total vehicle revenue miles by mode)	0	0	
Injuries (total number of reportable injuries per year)	5	0	
Injuries (rate per total	Less than .5 injuries per 100,000	Less than .5 injuries per	
vehicle revenue miles by mode)	vehicle revenue miles	100,000 vehicle revenue miles	
Safety events (total number of safety events per year)	10	1	
Safety events (rate per	Less than 1 reportable event per	Less than 1 reportable event	
total vehicle revenue miles by mode)	100,000 vehicle revenue miles	per 100,000 vehicle revenue miles	
Distance between Major Failures	10,000 miles	10,000 miles	
Distance between Minor Failures	3,200 miles	3,200 miles	

Table 7: Jaunt PTASP Performance Targets by Mode:

	Targets by Mode		
Performance Measures	Fixed Route	Paratransit/ Demand Response	
Fatalities (total number of reportable fatalities per year)	0	0	
Fatalities (rate per total vehicle revenue miles by mode)	0	0	
Injuries (total number of reportable injuries per year)	9	0	
Injuries (rate per total	Less than .5 injuries per 100,000	Less than .5 injuries per	
vehicle revenue miles by mode)	vehicle revenue miles	100,000 vehicle revenue miles	
Safety events (total number of safety events per year)	17	0	
Safety events (rate per	Less than 1 reportable event per	Less than 1 reportable event	
total vehicle revenue miles by mode)	100,000 vehicle revenue miles	per 100,000 vehicle revenue miles	
Distance between Major Failures	10,000 miles	10,000 miles	
Distance between Minor Failures	3,200 miles	3,200 miles	

Additional information and guidance on the Public Transportation Agency Safety Plan (PTASP) is available on FTAs Public Transportation Safety Plan webpage: <a href="https://www.transit.dot.gov/PTASP">https://www.transit.dot.gov/PTASP</a> and in the PTASP final rule factsheet:

https://www.transit.dot.gov/sites/fta.dot.gov/files/docs/regulations-and-guidance/safety/public-transportation-agency-safety-program/117281/ptasp-fact-sheet-02-06-2019.pdf.

Performance Based Planning and Programming in the TIP and LRTP:

As Performance Based Planning and Programming requirements are rolled out and targets are set, projects in the TIP have been assessed to connect project scopes, as identified in the TIP, to goals in the MPO Long Range Transportation Plan (LRTP 2045). The LRTP 2045 plan was developed with MAP-21 guidance and includes performance measures aligned with MAP-21. <u>These goals are set out in Chapter 4 of the 2045 Long Range Transportation Plan</u>, and listed below.

LRTP 2045 Goals:

- 1. ACCESSIBILITY & MOBILITY- Improve inter and intra-regional access and mobility for all users (people, goods, and services) by integrating various modes of transportation in an effort to improve connectivity and coordination among stakeholders.
- ECONOMIC DEVELOPMENT & LAND USE- Support the region's economic competitiveness by ensuring the integration of transportation and land use decisions in the planning process to enhance efficiency across all modes of transportation.
- 3. OPERATIONS & MAINTENANCE- Encourage and promote the cost-effective operations and maintenance of the regional transportation network that delivers optimal performance for all users.
- 4. SAFETY- Improve the geometric conditions and physical characteristics of the transportation network to reduce fatalities and serious injuries.
- 5. CONGESTION- Where appropriate, improve roadway design to reduce congestion for vehicles, freight, and transit.
- 6. ENVIRONMENT & COMMUNITY- Promote sustainable transportation improvements that avoid impacts on the environment and ensure nondiscriminatory planning in our region.

TIP linkage to adopted measures:

New TIP and LRTP projects are reviewed for their linkages to safety needs using the following steps:

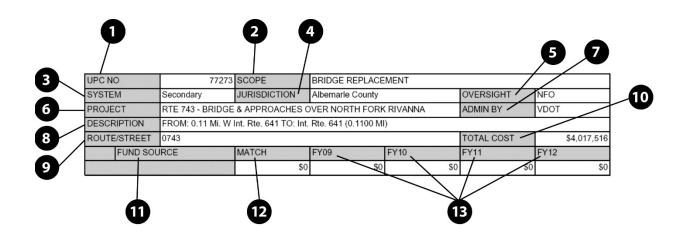
- Safety deficiencies are identified by analyzing crash data provided by VDOT as part of the Highway Safety Improvement Program.
- Proposed projects are reviewed for their impact on safety using crash modification factors based on project design.

#### **Resource Documents:**

1	2045 Long Range Transportation Plan	http://campo.tjpdc.org/process-documents/Irtp/	
2	Albemarle County Places29 Master Planning Process	http://www.albemarle.org/department.asp?department=cdd&relpage=3735	
3	29H250 Phase II Report	http://campo.tjpdc.org/reports-and-documents/us-29-hydraulic-250- bypass-intersections-study/	
4	Eastern Planning Initiative	http://campo.tjpdc.org/eastern-planning-initiative/	
5	Hillsdale Drive	http://www.hillsdaledrive.org/	
6	TJPDC Transportation	http://tjpdc.org/transportation-planning/	
7	Environmental Review Reports	Copies are available in both the central Richmond Office and each District Office. They are sent to local residencies within 30 days of any public hearing about the project to which they relate. For additional information on Environmental Review for TIP projects, contact Rick Crofford (VDOT, Culpeper District Assistant Environmental Manager).	

#### TIP User's Guide: Understanding the TIP Format

Project information appears for each project that currently receives federal funding through the Six-Year Improvement Program. The information for each of these projects appears in the chart format shown below and is provided to the MPO by VDOT. Terms are listed consistently in the grey boxes, while project-specific details are listed in the white boxes to the right of, or below, each term. Definitions for the numbered terms appear in the corresponding Glossary of Terms table. Project information will appear in the TIP if funding is necessary for miscellaneous follow-up costs (e.g. utility relocation, miscellaneous bill payment, etc.). Projects must be removed from the Six Year Program in order to be removed from the TIP.



#### **Glossary of Terms**

	Term	Definition
1	Universal	Number assigned to each project at its conception, remaining with the
	Project Code	project until completion.
	(UPC) Number	
2	Scope	Includes notes about the work to be covered by the project.
3	System	Indicates which system, program, or mode of transportation the project falls
		within. E.g. Interstate, Primary, Secondary, Urban, Rail, Transportation
		Enhancements, or Miscellaneous.
4	Jurisdiction	The jurisdiction (City of Charlottesville or Albemarle County) in which the
		project will occur.
5	Federal	FO: Indicates Federal Oversight in the project construction, contracting, and
	Oversight	management.
	Indicator	NFO: Indicates No Federal Oversight in the construction, contracting, and
	(FO or NFO)	management issues, and does not affect the standard environmental review
		process for transportation projects. All federally funded transportation
		projects must include the required environmental documents regardless of
		whether there is federal oversight required.

	Term	Definition						
6	Project/Project	Name of the Project and Phase (i.e. <i>PE: Preliminary Engineering</i> - Preliminary						
	Phase	field survey, utility location, environmental						
		drawings, final field inspections and public hearings will be done. This process						
		can take several months to years to complete; <i>RW: Right of Way</i> -						
		Negotiations with property owners take place						
		arrangements with utility companies are final						
		necessary for the project; or CN: Construction						
		prospective contractors for bids. Once the b	-					
		awarded, construction can begin.)	·					
7	Admin By	Entity responsible for the project						
8	Description	Limits of the project						
9	Route/Street	Local street name						
10	Total Cost	The total estimated cost (TO) reflecting the	best overall estimate available at					
		the time. Estimated costs begin as rough es						
		historical data, and are updated at critical st						
		inspection), as plans are more defined.						
11	Fund Source	FHWA funding sources are described below:						
	All designations	APD Appalachian Development	HPD TEA-21 Priority					
	except "State"	APL Appalachian Local Access	I Interstate					
	indicate that	<b>BH</b> Bridge Rehabilitation	IM Interstate Maintenance					
	federal funds	<b>BOND</b> Bonds/Interest	<b>NHS</b> National Highway System					
	are to be used	<b>BR</b> Bridge Replacement	OC Open Container					
	for at least a	<b>CMAQ</b> Congestion Mitigation & Air	<b>OT</b> Off the Top					
	portion of the	Quality						
	project.	<b>DEMO</b> Federal Demonstration	<b>RO</b> Repeat Offender					
		DT Dulles Toll Facilities	<b>RPT</b> Richmond-Petersburg Turnpl					
			Tolls					
		EN Enhancement	RS Rail Safety (100% Federal)					
		<b>FH</b> Forest Highway	<b>RSTP</b> Regional Surface					
			Transportation Program					
		FRAN Federal Reimbursement	<b>S</b> State					
		Anticipation Notes						
		FTA Federal Transit Authority Grant	<b>STP</b> Surface Transportation					
		HES Hazard Elimination Safety (Sec. 152)	<b>TFRA</b> Toll Facilities Revolving Dod					
12	Match	Dollar amount matched to federally funded						
		sources require a match of some sort; most						
		match is included in the obligations section						
		match can come from local, state or other so						
13	Current and	The amount of funding which is obligated fo	-					
	Future	An obligation represents a commitment from	-					
	Obligations	reimburse the state for the Federal share (e						
		cost. This commitment occurs when the pro						
		government executes the project agreemen						
		the dollar amount that a state may spend ar	nd expect reimbursement for					
		during each Federal fiscal year.						

<u>Additional Project Information</u> Each ungrouped project summary includes additional detail provided by the MPO, the City of Charlottesville, and Albemarle County. This information

appears in a small chart beneath the project's cost estimates and obligations, and includes detail describing the project's location, purpose, MPO endorsement status, and environmental review information, including:

Environmental Impact	An Environmental Impact Statement is prepared for projects which are
Statement (EIS)	expected to have a significant impact on the environment
Categorical Exclusions	Categorical Exclusions apply to projects which will not individually or
(CE)	cumulatively cause a significant environmental impact. Most CEs require minimal administrative review.
Program Categorical	Program Categorical Exclusions are pre-determined actions which do not
Exclusions (PCE)	require administration review.
Environmental	An Environmental Assessment is prepared for actions in which the
Assessment (EA)	significance of the environmental impact is not clear.
Not Available (NA)	Not available or not undertaken is when an any of the above have not yet been completed or are not needed.

## **TIP Financial Information**

#### **SYIP Allocations vs. TIP Obligations**

The SYIP is an allocation document similar to a capital outlay plan. Allocations are funds that are available in current and previous years (i.e., "the budget") and those forecasted for future years over the period covered in the SYIP. For example, the FY 2015-2020 SYIP became effective on July 1, 2014; at that time, FY 2015 allocations were combined with any remaining previous allocations that were on each project and together, all previous allocations represent the current budget on the project; funds for FY 2016 through FY 2020 are funds projected to be available in each of those years based on the most recent revenue forecast. Allocations come from several sources, including state, federal, and local funds and represent the amount of funding the Commonwealth has set aside to fund the cost of each project.

The TIP is an obligation document. Obligations are not allocations, but instead represent commitments by the federal government to reimburse the state for the federal share of a project's eligible costs. Thus, states do not receive funding in advance of beginning a project or phase; instead, a project or phase is authorized in a federal agreement under which FHWA or FTA commits to reimburse the state for a share of eligible costs. Obligations are identified in the STIP/TIP by project and project phase (i.e., Preliminary Engineering (PE), Right of Way (RW), and Construction (CN)), and are forecasted across a three-year period.

To better understand the relationship between allocations and obligations, consider the allocation as the money in your checking account that you plan to spend; consider the obligations as the checks you plan to write to cover costs incurred. Like balancing a checkbook, a project's obligations should be equal to or less than the amount of funding allocated to it, generally speaking. Since the TIP is an obligation document, it identifies the amount of funding anticipated to be reimbursed by the federal government, while the SYIP is an allocation

document that identifies the total amount of funding expected to be expended to deliver the specified projects and programs.

#### **TIP Financial Plan**

MAP-21's planning regulation 23 CFR 450.324(h) specifies the inclusion of a financial plan in the TIP that shows how the projects or project phases identified can reasonably be expected to be implemented with the available public and private revenues identified. TIP projects and phases are required to be consistent with the long-range plan and must be fully funded in the TIP. To the extent that funding is available or is reasonably expected to be available, priority projects and phases have been selected for inclusion in this TIP. The MPO and its member organizations have cooperatively developed financial forecasts for the TIP based on the latest official planning assumptions and estimates of revenue(s) and cost(s). The financial information is given by funding category for the projects listed and expected to be implemented during the four-year period beginning in FY 2021.

Some projects listed in the TIP may show \$0 for planned obligations. Possible reasons for this include:

- Project is complete and is awaiting financial closeout;
- Subsequent phases beyond four years;
- Information only, funding being pursued; or
- Project to be funded from [category] group funding.

In addition to construction projects, revenue projections have been made for maintaining and operating the region's highway and transit systems during the same four-year period. Funded TIP actions typically include, but are not limited to:

- transportation studies;
- ground transportation system improvement projects (fixed-guide, highway, bicycle, pedestrian, commuter lots, etc);
- public transit systems and services, including the components of coordinated human service mobility plans;
- system maintenance (monitoring, repair and/or replacement of system facilities and support sites; snow removal; mowing; painting; rest area or weigh station sites; etc); and
- system operations (ITS-TSM applications; traffic operations such as signalization, signal coordination, ramp meters, or message signs; roadside assistance; incident management; for the urbanized TMAs, their Congestion Management Process activities; VDOT traffic management centers; bridge-tunnel management; toll road or congestion pricing management; etc).

#### **Funding Sources**

The following provides a general overview of funding programs utilized in the development of the TIP.

#### Highway Funding Program:

BR/BROS

**Bridge Rehabilitation and Replacement** program provides funding for bridge improvements. Eligibility for funding is based on a rating of bridge condition by VDOT as a candidate for upgrading.

**DEMO** The federal transportation acts include demonstration, priority, pilot, or special interest projects in various Federal-aid highway and appropriations acts. These projects are generically referred to as "demonstration" or "demo" projects, because Congress initiated this practice of providing special funding for these projects to demonstrate some new or innovative construction, financing, or other techniques on specific projects.

EB/MG	The <i>Equity Bonus</i> (formerly known as <i>Minimum Guarantee</i> ) ensures that each State receives a specific share of the aggregate funding for major highway programs (Interstate Maintenance, National Highway System, Bridge, Surface Transportation Program, Highway Safety Improvement Program, Congestion Mitigation and Air Quality Improvement, Metropolitan Planning, Appalachian Development Highway System, Recreational Trails, Safe Routes to School, Rail-Highway Grade Crossing, Coordinated Border Infrastructure programs, and Equity Bonus itself, along with High Priority Projects), with every State guaranteed at least a specified percentage of that State's share of contributions to the Highway
IM	Account of the Highway Trust Fund.
	Interstate Maintenance (IM) program provides reconstruction, maintenance, and improvements to the National System of Interstate and Defense Highways. The Commonwealth Transportation Board (CTB) administers these programs.
NHS	<i>National Highway System</i> (NHS) projects can be funded only if they are on the National Highway System, which is established by Congress.
RSTP	<b>Regional Surface Transportation Program</b> (RSTP) provides funding for a broad range of capacity, operational, and congestion mitigation related improvements. Projects include road widening, rehabilitation, transit capital, research, environmental enhancements, intelligent transportation systems, planning, and others.
SAFETEA-LU	<i>The Safe Accountable, Flexible, and Efficient Transportation Equity Act:</i> <i>A Legacy for Users (SAFETEA-LU)</i> is the federal transportation bill that provides federal transportation funding to each state. The SAFETEA-LU funding category refers to funding earmarks that Congress included in the legislation for specific projects. This funding can only be used for the project(s) for which it is earmarked.
STP	Surface Transportation Program (STP) can be utilized on any project located on a roadway that is classified higher than a minor collector. Projects eligible for funding under this program include construction, reconstruction, and rehabilitation, and bridge projects on any public road. Local STP funds are designated as L-STP.
Non-Federal	Any funding that does not come from federal sources is grouped into the non-federal funding category.
EN	<b>Transportation Enhancement</b> funds have been made available for bicycle and pedestrian facilities through the Surface Transportation Program of the TEA-21. A 10% set aside from each state's allocation of STP funds must be used for Transportation Enhancement activities. Projects are available for funding on a statewide competition basis for enhancement grants. The Enhancement program includes a set aside for the Roadscapes Program, which provides funding for local jurisdictions to

apply for landscaping projects on state and federally maintained rightsof-way.

*Safe Routes to School* is a competitive grant program to enable and encourage children to safely walk and bicycle to school. Funds can be used for infrastructure improvements and educational programs.

#### Transit Funding Programs:

**Section 5307** Federal Transit Administration formula grants for transit operating assistance in urbanized areas.

**Section 5311** Federal Transit Administration formula grants transit operating assistance outside urbanized areas.

**Section 5317** Federal Transit Administration funds for Job Access and Reverse Commute grants to provide low-income individuals job access transportation.

**Section 5309** Federal Transit Administration discretionary grant funding for capital assistance for major bus related construction or equipment projects.

**Section 5310** Federal Transit Administration funds for private and non-profit organizations providing mass transportation services for the elderly and disabled.

**Non-Federal** Any funding that does not come from federal sources is grouped into the non-federal funding category.

#### Transit

SRS

Charlottesville Area Transit (CAT) uses the Transportation Improvement Program (TIP) development process of the TJPDC Metropolitan Planning Organization (MPO) to satisfy the public hearing requirements of 49 U.S.C. Section 5307(c). The TIP public notice of public involvement activities and time established for public review and comment on the TIP satisfies the program-of-projects requirements of the Urbanized Area Formula Program.

	FFY	2024	EFY	2025	FFY	2026	-	2027	TOTAL	
		2021		2020		2020		2021		
	Projected		Projected		Projected		Projected		Projected	
<b>F</b>	Obligation	Planned	Obligation	Planned	Obligation	Planned	Obligation	Planned	Obligation	Planned
Fund Source Federal	Authority	Obligation	Authority	Obligation	Authority	Obligation	Authority	Obligation	Authority	Obligation
BR	\$0	\$0	\$901,970	\$901,970	\$0	\$0	\$0	\$0	\$901,970	\$901,970
DEMO	\$0	\$0	\$7,368	\$7,368	\$0	\$0	\$0	\$0	\$7,368	\$7,368
HSIP	\$299,403	\$299,403	\$3,613,900	\$3,613,900	\$0	\$0	\$0	\$0	\$3,913,303	\$3,913,303
NHPP/E	\$0	\$0	\$644,319	\$644,319	\$2,158,332	\$2,158,332	\$0	\$0	\$2,822,651	\$2,822,651
NHS/NHPP	\$3,655,109	\$3,655,109	\$14,212,498	\$14,212,498	\$849,980	\$849,980	\$0	\$0	\$18,717,587	\$18,717,587
STP/STBG	\$1,985,902	\$1,985,902	\$8,882,013	\$8,882,013	\$4,109,922	\$4,109,922	\$0	\$0	\$14,977,837	\$14,977,837
Subtotal Federal	\$5,940,414	\$5,940,414	\$28,282,068	\$28,282,068	\$7,118,234	\$7,118,234	\$0	\$0	\$41,340,716	\$41,340,716
Other										
Non-Federal	\$6,160,904	\$6,160,904	\$0	\$0	\$0	\$0	\$0	\$0	\$6,160,904	\$6,160,904
State Match	\$7,730,306	\$7,730,306	\$5,908,389	\$5,908,389	\$1,779,557	\$1,779,557	\$0	\$0	\$8,184,408	\$8,184,408
Subtotal Other	\$13,891,210	\$13,891,210	<b>\$</b> 5,908,389	<b>\$</b> 5,908,389	\$1,779,557	\$1,779,557	\$0	\$0	\$14,345,312	\$14,345,312
Total	\$19,831,624	\$19,831,624	34,190,457	\$2,568,661	\$2,474,217	\$8,897,791	\$0	\$0	\$27,420,380	\$27,420,380
Federal - ACC (1)										
HSIP	\$139,196	\$139,196	\$0	\$0	\$0	\$0	\$0	\$0	\$139,196	\$139,196
NHPP/E	\$0	\$0	\$0	\$0	\$1,003,424	\$1,003,424	\$0	\$0	\$1,003,424	\$1,003,424
NHS/NHPP	\$0	\$0	\$380,421	\$380,421	\$1,046,362	\$1,046,362	\$316,432	\$316,432	\$1,743,215	\$1,743,215
STP/STBG	\$0	\$0	\$200,000	\$200,000	\$1,136,683	\$1,136,683	\$0	\$0	\$1,336,683	\$1,336,683
TAP	\$67,074	\$67,074	\$0	\$0	\$0	\$0	\$0	\$0	\$67,074	\$67,074
Subtotal Federal - ACC (1)	\$206,270	\$206,270	\$580,421	\$580,421	\$3,186,469	\$3,186,469	\$316,432	\$316,432	\$4,289,592	\$4,289,592
Statewide and/or Multip	le MPO – Federa	al (3)								
NHS/NHPP	\$1,031,697	\$1,031,697	\$0	\$0	\$0	\$0	\$0	\$0	\$1,031,697	\$1,031,697
Subtotal Federal - ACC (3)	\$1,031,697	\$1,031,697	\$0	\$0	\$0	\$0	\$0	\$0	\$1,031,697	\$1,031,697
Maintenance - Federal (	(4)									
NHFP	\$1,877,503	\$1,877,503	\$1,877,503	\$1,877,503	\$1,877,503	\$1,877,503	\$1,877,503	\$1,877,503	\$7,510,012	\$7,510,012
NHS/NHPP	\$5,678,620	\$5,678,620	\$1,380,499	\$1,380,499	\$528,620	\$528,620	\$528,620	\$528,620	\$8,116,359	\$8,116,359
STP/STBG	\$14,706,804	\$14,706,804	\$14,766,739	\$14,766,739	\$14,827,694	\$14,827,694	\$14,889,684	\$14,889,684	\$59,190,921	\$59,190,921
						-			-	

## Table C: CAMPO Federal Funding Categories Fiscal Constraint by Year (Hwy 2024-2027)

Subtotal	\$22,262,927	\$22,262,927	\$18,024,741	\$18,024,741	\$17,233,817	\$17,233,817	\$17,295,807	\$17,295,807	\$74,817,292	\$74,817,292
Maintenance - Federal										
(4)										

(1) ACC -- Advance Construction -- Funding included in Federal Category based on year of AC Conversion

(2) CMAQ/RSTP includes funds for TRANSIT projects

(3) Statewide and/or Multiple MPO - Federal - Funding to be obligated in Multiple MPO Regions and/or Statewide for projects as identified

(4) Maintenance Projects - Funding to be obligated for maintenance projects as identified

## Interstate Projects

UPC	NO	115869	SCOPE	Safety		
SYST	TEM	Interstate	JURISDICTION	Statewide	OVERSIGHT	NFO
PRO	JECT				ADMIN BY	VDOT
DESC	CRIPTION	#ITTF20 STATEWIE	DE TECHNOLOGY	FOR OPERATION	S	
PRO	GRAM NOTE	PE Plan Obligation	\$913,491			
ROU	TE/STREET	9999			TOTAL COST	\$2,000,000
	FUNDING SOURCE	MATCH	FY24	FY25	FY26	FY27
PE	Federal – AC	\$0	\$1,086,509	\$0	\$0	\$0
PE	Federal – NHS/NHPP	\$0	\$913,491	\$0	\$0	\$0
MPO	Notes	Previous \$1,950,000	0			

## **Primary Projects**

		1				
UPC	NO	77383	SCOPE	Reconstruction w	Added Capacity	
SYST	ГЕМ	Primary	JURISDICTION	Albemarle	OVERSIGHT	NFO
		,		County		
PRO	JECT	RTE 29 – WIDENIN	G & CORRIDOR IN	/IPROVEMENTS	ADMIN BY	VDOT
DESC	CRIPTION	FROM: Route 643 (	Polo Grounds Road	d) TO: Route 1719	(Town Center Driv	ve) (1.8300 MI)
PRO	GRAM NOTE	Linked with UPC 10	6136 & 106137			
ROU	TE/STREET	0029			TOTAL COST	\$50,235,940
	FUNDING	MATCH	FY24	FY25	FY26	FY27
	SOURCE					
PE	Federal –	\$0	(\$304,685)	\$0	\$0	\$0
	NHS/NHPP					
RW	Federal –	\$0	(\$4,612,073)	\$0	\$0	\$0
	NHS/NHPP					
CN	Federal =	\$0	\$9,758,749	\$0	\$0	\$0
AC	AC Other					
MPO	Notes	Part of the Route 29	Solutions Project.	Complete waiting	closeout.	

UPC	NO	106136 SCOPE Reconstruction w/Added Capacity				
SYS		Primary	JURISDICTION	Albemarle County	OVERSIGHT	FO
PRO	JECT	US-29 RIO ROAD O	-		ADMIN BY	VDOT
DESCRIPTION FROM: ROUTE 851 (DOMINION DRIVE) TO: ROUTE 1417 (WOODBROOK DRI (1.0000 MI)					ROOK DRIVE)	
PRO	GRAM NOTE	LINKED WITH UPC	77383 & 106137			
ROU	TE/STREET	SEMINOLE TRAIL (0029)			TOTAL COST	\$66,463,579
	FUNDING SOURCE	MATCH	FY24	FY25	FY26	FY27
RW AC	Federal – AC OTHER	\$0	\$5,901,475	\$0	\$0	\$0
CN AC	··· ··· ··· ··· ··· ··· ··· ··· ··· ··			\$0	\$0	\$0
MPO	Notes	Part of the Route 29	Solutions Project.	Complete wa	iting closeout.	

## **Secondary Projects**

UPC NO	111779	SCOPE	Bridge Replacement without Added Capacity		
SYSTEM	Secondary	JURISDICTION	Albemarle	OVERSIGHT	NFO
			County		
PROJECT	Rte. 702 – Bridge R	eplacement Str. 64	01	ADMIN BY	VDOT
DESCRIPTION	FROM: 0.04 MI. W.	MOREY CREEK T	O: 0.04 MI. E.	MOREY CREEK	(0.0800 MI)
PROGRAM NOTE					

ROU	TE/STREET	FONTAINE AVE EXT (0702)			TOTAL COST	\$3,499,960
	FUNDING SOURCE	MATCH	FY24	FY25	FY26	FY27
		\$0	\$0	\$0	\$0	\$0
MPO Notes Part of the Route 29 Solutions Project. Complete waiting closeout.						

UPC NO	106137	SCOPE	ction Roadway		
SYSTEM	Secondary	JURISDICTION	Albemarle	OVERSIGHT	NFO
			County		
PROJECT	BERKMAR DRIVE		STRUCTION	ADMIN BY	VDOT
	OF NEW ROADWA	Y)			
DESCRIPTION	FROM: HILTON HE	IGHTS ROAD TO:	TOWNCENTE	ER DRIVE (2.300	0 MI)
PROGRAM NOTE	LINKED WITH UPC	77383 & 106136			
ROUTE/STREET	BERKMAR DRIVE	EXTENDED (1403	)	TOTAL COST	\$46,211,254
FUNDING	MATCH	FY24	FY25	FY26	FY27
SOURCE					
	\$0	\$0	\$0	\$0	\$0
MPO Notes	Part of the Route 29	Solutions Project.	Complete wa	iting closeout.	

## **Urban Projects**

UPC	NO	110381	SCOPE			
						1150
SYS	IEM	Urban	JURISDICTION	Charlottesville	OVERSIGHT	NFO
PRO	JECT	#HB2.FY17 EMME	ET ST. STR SCAPI	E & INTSECT	ADMIN BY	VDOT
		GARVEE DEBT S	ERVICE			
DES	CRIPTION					
PRO	GRAM NOTE	Includes \$1,552,308 FFY24, \$380,421 GA FFY26, \$316,432 GA FFY28-38. Total GA	49,178 GARVEE D ,378,067 GARVEE	ebt Service Interest Debt Service Interest		
ROU	TE/STREET	0000		TOTAL COST	\$8,138,624	
	FUNDING SOURCE	MATCH	FY24	FY25	FY26	FY27
PE	Federal – AC CONVERSION	\$0	\$0	\$380,421	\$349,178	\$316,432
	Federal – NHS/NHPP	\$0	\$382,163	\$0	\$0	\$0
PE	TOTAL	\$0	\$382,163	\$380,421	\$349,178	\$316,432
PE	Federal - AC	\$0	\$2,424,098	\$0	\$0	\$0
AC		· ·	, , ,	* -	* -	τ -
MPO	Notes	Smart Scale project	ct	•	•	

UPC	NO	75878	SCOPE	Bridge Replace	Bridge Replacement w/o Added Capacity		
SYS	ГЕМ	Urban	JURISDICTION	Charlottesville	OVERSIGHT	NFO	
PRO	JECT	#SGR – RTE 20 –	BRIDGE REPLAC	EMENT	ADMIN BY	Locally	
DESCRIPTION FROM: GARRETT ST/LEVY AVE (0.173 mi south of V (0.095 north of Water St) (0.2680MI)				Vater St.) TO: EA	ST MARKET ST		
PRO	GRAM NOTE						
ROU	TE/STREET	9 <sup>TH</sup> ST NE (0020)			TOTAL COST	\$38,078,180	
	FUNDING SOURCE	MATCH	FY24	FY25	FY26	FY27	
PE	Federal- STP/STBP	\$44,502	\$178,006	\$0	\$0	\$0	
RW	Federal- STP/STBG	\$0	(\$249,678)	\$0	\$0	\$0	
CN	Federal – NHS/NHPP	\$0	\$4,280,739	\$0	\$0	\$0	
	Federal – STP/STBG	\$0	\$0	\$2,656,780	\$0	\$0	
	Other	\$6,160,904	\$6,160,904	\$0	\$0	\$0	
CN T	OTAL	\$6,160,904	\$10,441,643	\$2,656,780	\$0	\$0	

CN AC	Federal – AC Other	\$0	\$13,745,208	\$0	\$0	\$0
MPC	Notes					

UPC	NO	60233	SCOPE	New Constructi	on Roadway	
SYS	TEM	Urban	JURISDICTION	Charlottesville	OVERSIGHT	NFO
PRO	JECT	HILLSDALE DRIV	E EXTENDED (3 L	ANES)	ADMIN BY	Locally
DES	CRIPTION	FROM: GREENBRIE	R DRIVE TO: HYDR	AULIC ROAD (0.8	500 MI)	
PRO	GRAM NOTE					
ROUTE/STREET HILLSDALE DRIVE (U000)			E (U000)		TOTAL COST	\$27,081,640
	FUNDING SOURCE	MATCH	FY24	FY25	FY26	FY27
RW AC	Federal – AC OTHER	\$0	\$548,132	\$0	\$0	\$0
CN AC	Federal – AC OTHER	\$0	\$13,605,896	\$0	\$0	\$0
MPO	MPO Notes Rt 29 Solutions project. Finished, waiting financial clo to tie into Hydraulic Rd.			ting financial clos	e out. Added nev	v road, realigned

## **Project Groupings**

GROU	PING	Construction: Bri	dge Rehabilitation	econstruction		
ROUTE	E/STREET				TOTAL COST	\$9,624,826
	FUNDING SOURCE	MATCH	FY24	FY25	FY26	FY27
RW AC	Federal – AC OTHER	\$0	\$180,000	\$0	\$0	\$0
CN	Federal – BR	\$225,493	\$0	\$901,970	\$0	\$0
CN AC	Federal – AC OTHER	\$0	\$0	\$3,138,620	\$1,329,631	\$0
MPO Notes						

GROUP	ING	Construction: Safe	ty/ITS/Operational Ir	nprovements		
ROUTE/STREET					TOTAL COST	\$243,333,199
	FUNDING SOURCE	MATCH	FY24	FY25	FY26	FY27
PE	Federal – NHS/NHPP	\$359,838	\$1,439,351	\$0	\$0	\$0
	Federal – STP/STBG	\$188,821	\$0	\$558,344	\$196,940	\$0
PE TOT	AL	\$548,659	\$1,439,351	\$558,344	\$196,940	\$0
PE AC	Federal – AC OTHER	\$0	\$0	\$1,358,602	\$1,020,168	\$0
RW	Federal – AC CONVERSION	\$8,500	\$76,500	\$0	\$0	\$0
	Federal – HSIP	\$7,339	\$66,051	\$0	\$0	\$0
	Federal – NHPP/E	\$116,080	\$0	\$464,319	\$0	\$0
	Federal – NHS/NHPP	\$1,167,127	\$683,924	\$3,984,583	\$0	\$0
	Federal – STP/STBG	\$1,062,923	\$658,812	\$574,453	\$3,018,427	\$0
RW TO	ΓAL	\$2,361,969	\$1,485,287	\$5,023,355	\$3,018,427	\$0
RW AC	Federal – AC OTHER	\$0	\$1,076,520	\$472,543	\$0	\$0
CN	Federal – AC CONVERSION	\$656,127	\$62,696	\$0	\$2,596,643	\$0
	Federal - DEMO	\$1,842	\$0	\$7,368	\$0	\$0

	Federal – HSIP	\$427,472	\$233,352	\$3,613,900	\$0	\$0
	Federal – NHPP/E	\$589,583	\$0	\$200,000	\$2,158,332	\$0
	Federal – NHS/NHPP	\$3,215,896	\$1,785,690	\$10,227,915	\$849,980	\$0
	Federal – STP/STBG	\$365,300	\$319,784	\$246,860	\$894,555	\$0
CN TOT	AL	\$5,256,220	\$2,401,522	\$14,296,043	\$6,499,510	\$0
CN AC	Federal – AC OTHER	\$0	\$28,744,480	\$11,105,149	\$2,967,848	\$0
MPO No	otes					

GROUF	PING	Construction: Tra	ansportation Enha	ncement/Byway/	Non-Traditional	
ROUTE/STREET					TOTAL COST	\$10,365,594
	FUNDING SOURCE	MATCH	FY24	FY25	FY26	FY27
PE	Federal – AC CONVERSION	\$16,769	\$67,074	\$0	\$0	\$0
RW	Federal – AC CONVERSION	\$110,162	\$0	\$200,000	\$240,648	\$0
	Federal – STP/STBG	\$269,745	\$1,078,978	\$0	\$0	\$0
RW TO	TAL	\$379,907	\$1,078,978	\$200,000	\$240,000	\$0
RW AC	Federal – AC OTHER	\$0	\$550,811	\$0	\$0	\$0
CN	Federal – STP/STBG	\$1,211,394	\$0	\$4,845,576	\$0	\$0
	Federal – AC OTHER	\$0	\$0	\$0	\$300,811	\$0
MPO N	otes					

GROUP	ING	Maintenance: Prev	entive Maintenance	and System Prese	rvation	
PROGR	RAM NOTE Funding identified to be obligated districtwide as projects are identified.					
ROUTE/	STREET				TOTAL COST	\$49,752,817
	FUNDING SOURCE	MATCH	FY24	FY25	FY26	FY27
CN	Federal – AC CONVERSION	\$0	\$0	\$851,879	\$0	\$0
	Federal - NHS/NHPP	\$0	\$5,150,000	\$0	\$0	\$0
	Federal – STP/STBG	\$0	\$10,482,284	\$10,525,317	\$10,569,082	\$10,613,591
CN TOT	AL	\$0	\$15,632,284	\$11,377,196	\$10,569,082	\$10,613,591
CN AC	Federal – AC OTHER	\$0	\$1,560,664	\$0	\$0	\$0
MPO No	otes					

GROUP	ING	Maintenance: Preventive Maintenance for Bridges					
PROGR	AM NOTE	Funding identified	Funding identified to be obligated districtwide as projects are identified.				
ROUTE/STREET					TOTAL COST	\$18,387,625	
	FUNDING SOURCE	MATCH	FY24	FY25	FY26	FY27	
CN	Federal - NHFP	\$0	\$1,877,503	\$1,877,503	\$1,877,503	\$1,877,503	
	Federal - NHS/NHPP	0	\$528,620	\$528,620	\$528,620	\$528,620	
	Federal – STP/STBG	\$0	\$2,177,888	\$2,186,388	\$2,195,033	\$2,203,824	
CN TOTAL		\$0	\$4,584,011	\$4,592,511	\$4,601,156	\$4,609,947	
MPO No	otes						

GROUPING Maintenance: Traffic and Safety Operations
---

PROGR	AM NOTE	Funding identified to be obligated districtwide as projects are identified.				
ROUTE/	STREET				TOTAL COST	\$8,237,514
	FUNDING SOURCE	MATCH	FY24	FY25	FY26	FY27
CN	Federal – STP/STBG	\$0	\$2,046,632	\$2,055,034	\$2,063,579	\$2,072,269

## **Rail Projects**

UPC	NO	124309/120532	SCOPE	Operational exp	enses related to two	o trains.						
SYST	ΓEM	Primary	JURISDICTION	Charlottesville-A	lbemarle MPO	OVERSIGHT	NFO					
PRO	JECT	Virginia State-S	upported Amtrak	Operations		ADMIN BY	VPRA					
DESC	CRIPTION		enses for two trains on the Roanoke route (Route 46). The cost included is only for a portion of the route an e train costs estimated for the jurisdiction.									
PRO NOTE	GRAM E	TIP AMD - FY 2 Operations	2024-2027 Transportation Improvement Program (TIP) Amendment – Virginia State-Support Amtrak									
ROUT	TE/STREET	Roanoke Opera	tions (Route 46)			TOTAL COST		\$22,170,853*				
	FUNDING	SOURCE	Previous Funding	FY24	FY25	FY26	FY27	Total FY24-27				
PE	Federal CN	ЛAQ	\$0	\$1,701,699	\$1,771,225	\$1,904,175	\$1,982,655	\$7,359,754				
PE	State CMA	.Q	\$0	\$425,425	\$442,806	\$476,044	\$495,664	\$1,839,938				
PE	VPRA		\$3,771,469	\$2,127,123	\$2,214,031	\$2,380,219	\$2,478,318	\$9,199,692				
WPO	Notes		as the funding is Table 2 of EPA's * Total cost inclu these are operati	going towards "o Transportation c des operating ex ng expenses with	penses from previo nout an end date.	e," which is specifica	ally listed as being mated expenses th	exempt in nrough FY27 as				
*Amendment #1: The CA-MPO Policy Board approved addition of this project to the TIP on Augu 2023. Adjustment #4: This project is being removed from the CA-MPO TIP and being replaced by the st projects described in Amendment #13 (UPC 120532) and #14 (UPC 124309).(4/5/24)												

UPC N	10	120532	SCOPE	Other							
SYST	EM	Miscellaneous	JURISDICTION	Statewide		OVERSIGHT	NFO				
PROJ	ECT	#SMART22 #I81C	IP - INTERCITY RAI	L SERVICE EXPAN	ADMIN BY	DRPT					
DESC	RIPTION	FROM: NA TO: NA									
PROG NOTE		\$232,218,890 (Oth		-2027 Transportation Improvement Program (TIP) Amendment – add \$15,296,413 (CM), er: State) & \$4,688,475 (AC-CM) FFY24, add \$670,243 (ACC-CM) FFY25, add \$819,001 (ACC-CM) .231 (ACC-CM) FY27							
ROUT	E/STREET	NA (9999)			TOTAL COST	\$257,200,000*					
	FUNDING	SOURCE	Match	FY24	FY25	FY26	FY27				
CN	Federal – A	AC CONVERSION	\$1,172,119	\$0	\$670,243	\$819,001	\$3,199,231				
	Federal - C	MAQ	\$3,824,103	\$15,296,413	\$0	\$0	\$0				
	Other		\$0	\$232,218,890	\$0	\$0	\$0				
CN TO	TAL		\$4,996,222	\$247,515,303	\$670,243	\$819,001	\$3,199,231				
CN AC	Federal - A	C	\$1,172,119	\$4,688,475	\$0	\$0	\$0				
MPO N	lotes		submitted in the CTI fluidity improvement	B's SMART SCALE s between Manassa	ntercity rail service ex application: The rail ca s and Roanoke, includ Ilverton; passenger ra	apacity improvements ding the construction of	include network of an approximately				

	to the NS Roanoke West yard; acquisition of the Virginian line between Salem and Christiansburg; and signal and speed improvements between Christiansburg and Salem, VA. The funding indicated here represents funding that is allocated statewide, a portion of which will be allocated within the Charlottesville-Albemarle MPO. (4/5/24)
--	---

UPC N	10	124309	SCOPE	Other							
SYSTE	EM	Miscellaneous	JURISDICTION	Statewide		OVERSIGHT	NFO				
PROJE	ECT	Transforming Rail	in Virginia / VPRA		ADMIN BY	DRPT					
DESC	RIPTION	FROM: 0 TO: 0									
PROG NOTE	RAM			901,009 (CM), \$43,296,138 (AC-CM) & \$117,578,455 (Other: State) FFY24, add \$19,197,761 (ACC- 2,363 (ACC-CM) FFY26, \$1,796,014 (ACC-CM) FFY27							
ROUT	E/STREET	9999				TOTAL COST	\$274,074,889*				
	FUNDING	SOURCE	Match	FY24	FY25	FY26	FY27				
PE	Federal – A	AC CONVERSION	\$10,824,035	\$0	\$19,197,761	\$22,302,363	\$1,796,014				
	Federal - C	MAQ	\$20,475,252	\$81,901,009	\$0	\$0	\$0				
	Other		\$0	\$117,578,455	\$0	\$0	\$0				
PE TO	TAL		\$31,299,287	\$199,479,464	\$19,197,761	\$22,302,363	\$1,796,014				
PE AC	Federal - A	C	\$10,824,035	\$43,296,138	\$0	\$0	\$0				
MPO N	lotes		*Adjustment #6: This is funding is coupled with UPC 120532 to support intercity rail service mprovements and expansion between Roanoke and Washington, DC, Richmond, Newport News, and Norfolk, and extend Amtrak service from Roanoke to the New River Valley. The funding indicated here represents funding that allocated statewide, a portion of which will be allocated within the Charlottesville-Albemarle MPO. (4/5/24)								

#### **CAT Summary**

The following tables are based on CAT's FY2020 Transit Development Plan (TDP). The TDP serves as a guide regarding the ongoing and future operations of CAT. It provides a review of CAT's operational performance and objectives to direct performance improvements and expansions. All amounts are reported in units of \$1,000.

Charlottesville Transit	Previous Funding	FY 2024	FY 2025	FY 2026	FY 2027	Total FY2024-2027	
FTA 5307	2,867	2,867	2,954	2,983	2,998	FTA 5307	FTA 5307
FTA 5307-JAUNT	957	957	971	986	1,000	FTA 5307- JAUNT	FTA 5310
FTA 5339	1,665	2,227	1,530	1,240	1,171	FTA 5339	FTA 5311
State	7,313	8,733	6,859	5,970	5,805	State	FTA 5337
Local	3,927	4,565	5,582	6,742	6,422	Local	FTA 5339
Revenues	107	110	112	115	118	Revenues	FTA ADTAP
Totals	16,836	19,459	18,008	18,036	17,514		Flexible STP

This summary table was updated to reflect the modifications and amendments that were approved by the MPO Policy Board on January 24, 2024. Funding sources shown in the original summary table that were not programmed were removed.

Charlottesville Transit	Previous Funding	FY 2024	FY 2025	FY 2026	FY 2027	-	Total FY2024-2027
FTA 5307	5,410	5,414	5,171	5,485	4,024	FTA 5307	20,094
FTA 5310		103	163	169	178	FTA 5310	613
FTA 5311	4,170	4,104	4,282	3,823	3,775	FTA 5311	15,984
FTA 5337						FTA 5337	
FTA 5339	1,665	1,984	1,530	1,265	27	FTA 5339	4,806
FTA ADTAP						FTA ADTAP	
Flexible STP						Flexible STP	
RSTP						RSTP	
Other Federal	68					Other Federal	
State	10,431	9,590	8,426	7,502	4,542	State	30,060
Local	9,815	11,785	13,186	13,120	14,370	Local	52,461
Revenues	697	506	409	424	906	Revenues	2,245
Totals	32,256	33,486	33,167	31,788	27,822		126,263

This was the original summary table that was produced when the TIP was adopted by the MPO Policy Board. It was erroneously included as the CAT Summary even though it reflects funding received by both CAT and Jaunt. The original table remains in the TIP as historical documentation.

	Previous Funding	FY2024	FY2025	FY2026	FY2027	Total FY2024-	FY2027		
TIP ID:	CAT0001	Title: Operat	ing Assistance			Recipient:	Charlottesville Area Transit		
FTA 5307	2,867	2,867	2,954	2,983	2,998	FTA 5307	11,802		
FTA 5307 - Jaunt	957	957	971	986	1,000	Flexible STP	3,914		
FTA 5307 - ARP	1,586	1,788	1,361	1,338	-		4,487		
State	3,231	3,302	3,113	2,925	2,925	State	12,265		
Local	3,514	4,167	5,368	5,710	5,710	Local	20,955		
Revenues	107	110	112	115	118	Revenues	455		
Year Total	12,262	2,867	2,954	2,983	2,998	Year Total	53,878		
Description:	Adjustment #1: This block was modified to include the 5307 funding that CAT passes through to Jaunt as the sub-recipient operating CAT's paratransit services within the urbanized area.								

	Previous Funding	FY2024	FY2025	FY2026	FY2027	Total FY2024	-FY2027
TIP ID:	CAT0001	Title: Opera	ating Assistance			Recipient:	Charlottesville Area Transit
FTA 5307	4,453	4,463	4,210	4,514	3,043	FTA 5307	16,229
Flexible STP	-	-	-	-	-	Flexible STP	-
State	3,231	3,106	2,972	2,839	2,896	State	11,813
Local	3,514	4,125	5,252	5,325	6,525	Local	21,227
Revenues	107	110	113	115	585	Revenues	922
Year Total	11,305	11,804	12,546	12,793	13,049	Year Total	50,191
Description:			•	•			

	Previous Funding	FY2024	FY2025	FY2026	FY2027	Total FY2024	-FY2027			
TIP ID:	CAT0002	Title: Expa	Title: Expansion - Rolling Stock				Charlottesville Area Transit			
FTA 5339	519	672	984	800	-	FTA 5339	2,456			
State	1,262	1,632	2,389	1,942	-	State	5,963			
Local	74	96	140	114	-	Local	350			
Year Total	1,855	2,400	3,513	2,856	-	Year Total	8,769			
Description:		Adjustment #2: This block was modified to update the FY2024 amounts based on actual funding allocations and increase the amounts anticipated in FY26 based on agency funding requests.								

ara ara ara ara ara ara ara k k k	Previous Funding	FY2024	FY2025	FY2026	FY2027	Total FY2024-	Total FY2024-FY2027		
TIP ID:	CAT0002	Title: Expan	sion - Rolling St	ock		<b>Recipient:</b>	Charlottesville Area Transit		
Flexible STP	-	-	-	-	-	Flexible STP	-		
FTA 5339	520	621	984	577	-	FTA 5339	2,182		
State	1,262	1,508	2,389	1,401	-	State	5,298		
Local	74	89	141	82	-	Local	311		
Year Total	1,855	2,218	3,513	2,060	-	Year Total	7,791		
Description:				•	•				

e a a che ha ha a a a a che ha ha a a a a che ha ha a a a che h

	Previous Funding	FY2024	FY2025	FY2026	FY2027	Total FY2024-F	FY2027			
TIP ID:	CAT0003	Title: Replace	Title: Replacement - Rolling Stock Recipient: Charl							
FTA 5339	898	1,242	517	329	1,144	FTA 5339	3,232			
State	2,180	3,016	1,255	800	2,779	State	7,850			
Local	128	177	74	47	164	Local	462			
Year Total	3,206	4,435	1,846	1,176	4,087	Year Total	11,544			
Description:		Amendment #2: The CA-MPO Policy Board approved amendments to the FY2024 amounts based on actual funding allocations for FY2024. Based on planned replacement schedule, funding will be reduced in FY2026.								

,	Previous Funding	FY2024	FY2025	FY2026	FY2027	Total FY2024-FY2027		
TIP ID:	CAT0003	Title: Replace	ement - Rolling S	Stock		Recipient:	Charlottesville Area Transit	
Flexible STP	-	-	-	-	-	Flexible STP	-	
FTA 5339	898	1,059	517	577	-	FTA 5339	2,152	
State	2,180	2,571	1,256	1,401	-	State	5,227	
Local	128	151	74	82	-	Local	307	
Year Total	3,206	3,781	1,846	2,060	-	Year Total	7,687	
Description:			unenenenenenenenenen		un nan an a			

	Previous Funding	FY2024	FY2025	FY2026	FY2027	Total FY2024-	Total FY2024-FY2027	
TIP ID:	CAT0007	Title: Passe	enger Shelters		Recipient:	Charlottesville Area Transit		
Flexible STP	-	-	-	-	-	Flexible STP	-	
FTA 5339	-	64	26	26	26	FTA 5339	142	
State	-	156	62	62	62	State	342	
Local	-	9	4	4	4	Local	21	
Year Total	-	229	92	92	92	Year Total	505	
Description:								

	Previous Funding	FY2024	FY2025	FY2026	FY2027	Total FY2024-FY2027		
TIP ID:	CAT0009	Title: Purchas	e Support Vehic	les	Recipient:	Charlottesville Area Transit		
FTA 5339	25	22	-	28	-	FTA 5339	50	
State	61	55	-	68	-	State	123	
Local	4	3	-	4	-	Local	7	
Year Total	90	80	-	100	-	Year Total	180	
Description:	Adjustment #3: This block was modified to update the FY2024 amounts based on actual funding allocations.							

	Previous Funding	FY2024	FY2025	FY2026	FY2027	Total FY2024-	FY2027
TIP ID:	CAT0009	Title: Purch	nase Support Ve	ehicles		Recipient:	Charlottesville Area Transit
Flexible STP	-	-	-	-	-	Flexible STP	-
FTA 5339	25	14	-	28	-	FTA 5339	42
State	61	34	-	68	-	State	102
Local	4	2	-	4	-	Local	6
Year Total	90	50	-	100	-	Year Total	150
Description:			un nanananananan	una manana manana manana manana manana manana manana manana mana manana manana mana mana mana mana mana mana ma		uncumuncumuncumuncum	

	Previous Funding	FY2024	FY2025	FY2026	FY2027	Total FY2024-I	FY2027
TIP ID:	CAT0011	Title: Purchas	e Shop Equipm	ent		Recipient:	Charlottesville Area Transit
FTA 5339	98	63	-	-	-	FTA 5339	63
State	238	153	-	-	-	State	153
Local	14	9	-	-	-	Local	9
Year Total	350	225	-	-	-	Year Total	225
Description							

	Previous Funding	FY2024	FY2025	FY2026	FY2027	Total FY2024-I	Y2027
TIP ID:	CAT0012	Title: Purchas	e Vehicle Locato	or System		Recipient:	Charlottesville Area Transit
FTA 5339	-	154	-	-	-	FTA 5339	154
State	-	374	-	-	-	State	374
Local	-	22	-	-	-	Local	22
Year Total	-	550	-	-	-	Year Total	550
Description:							

	Previous Funding	FY2024	FY2025	FY2026	FY2027	Total FY2024-I	FY2027
TIP ID:	CAT0014	Title: Purchas	e Misc Equipme	ent		Recipient:	Charlottesville Area Transit
FTA 5339	70	4	3	1	1	FTA 5339	9
State	171	10	7	3	3	State	24
Local	10	1	-	-	-	-	-
Year Total	252	15	10	5	5	Year Total	34
Description:							•

	Previous Funding	FY2024	FY2025	FY2026	FY2027	Total FY2024-F	Y2027
TIP ID:	CAT0017	Title: Purchas	e Surveillance/S	Security Equipn	nent	Recipient:	Charlottesville Area Transit
FTA 5339	56	6	-	56	-	FTA 5339	62
State	135	14	-	136	-	State	150
Local	-	-	-	-	-	Local	-
Year Total	190	20	-	192	-	Year Total	212
Description:							

	Previous Funding	FY2024	FY2025	FY2026	FY2027	Total FY2024-I	FY2027
TIP ID:	CAT0020	Title: Purchas	e Transit Radio	System		Recipient:	Charlottesville Area Transit
FTA 5339	-	-	-	-	-	FTA 5339	
State	35	-	-	-	-	State	
Local	183	-	-	-	-	Local	
Year Total	218	-	-		-	Year Total	
Description:							•

	Previous Funding	FY2024	FY2025	FY2026	FY2027	Total FY2024	-FY2027
TIP ID:	CAT0021	Title: Capit	al Facilities Rer	ovations		Recipient:	Charlottesville Area Transit
FTA 5339	-	628	-	9,773	6,302	FTA 5339	16,703
State	-	1,526	-	10,435	6,850	State	18,811
Local	-	90	-	867	548	Local	1,505
Year Total	-	2,244	-	21,075	13,700	Year Total	37,019
Description:	to the Opera The second i	ations Annex to improvement i	o include two ad s for the Admini	ditional bays, b strative Offices	ays for alternati to include reno	ve fuel vehicles a vations and the a	ojects. The first is improvements nd other facility improvements. ddition of training facilities. once plans are reviewed and

# **TJPDC Summary**

The TJPDC received FTA 5310 starting in FY 2024 to launch a Mobility Management program to operate a one-call-one-click ride referral and information center to support improved mobility for seniors and individuals with disabilities throughout the region.

	Previous Funding	FY2024	FY2025	FY2026	FY2027	Total FY2024	-FY2027
TIP ID:	TJPDC1	Title: Mobi	lity Management	:		Recipient:	TJPDC
FTA 5310	-	95	-	-	-	FTA 5310	29
State	-	19	-	-	-	State	-
Local	-	5	-	-	-	Local	16
Year Total	-	119	-	-	-	Year Total	45
Description:			ew project being a ice for seniors an			•	or the TJPDC to launch and

# **Rail Summary**

The Commonwealth programmed \$111 million in CMAQ funds to the Virginia Passenger Rail Authority to be used on four state-supported Amtrak routes. FHWA confirmed CMAQ funding can be used for new Amtrak state-supported service in the Commonwealth, to be applied to gross operational and capital equipment expenses.

UPC N	NO	20299/25137	SCOPE	Operational e	xpenses related to	two trains.				
SYSTE	M	Primary	JURISDICTION	Charlottesville	e-Albemarle MPO	OVERSIGHT				
PROJ	ECT	Virginia State-Su	oported Amtrak Oper	ations		ADMIN BY	VPRA			
DESC	RIPTION		iting expenses for two trains on the Roanoke route (Route 46). The cost included is only for a n of the route and a portion of the train costs estimated for the jurisdiction.							
PROG	GRAM NOTE	TIP AMD - FY 202 Support Amtrak (	4-2027 Transportatio Operations	on Improvemer	nt Program (TIP) An	nendment – Virgi	inia State-			
ROUT	E/STREET	Roanoke Operati	anoke Operations (Route 46) TOTAL COST \$22,170,853*							
	FUND SOL	JRCE	Previous Funding	FY24	FY25	FY26	FY27	Total FY24-27		
PE	Federal CN	1AQ	\$0	\$1,701,699	\$1,771,225	\$1,904,175	\$1,982,655	\$7,359,754		
PE	State CMA	Q	\$0	\$425,425	\$442,806	\$476,044	\$495,664	\$1,839,938		
PE	VPRA		\$3,771,469	\$2,127,123	\$2,214,031	\$2,380,219	\$2,478,318	\$9,199,692		

Notes:

- Oversight No federal oversight
- Regionally Significant for Air Quality No, FHWA considers the CMAQ-funded Amtrak projects to be exempt from air quality conformity requirements as the funding is going towards "operating assistance," which is specifically listed as being exempt in Table 2 of EPA's Transportation conformity rule.
- \* Total cost includes operating expenses from previous funding and estimated expenses through FY27 as these are operating expenses without an end date.

# Jaunt Summary<sup>1</sup>

JAUNT completed its 2022 Transit Development Plan in December of the same year to more closely align with operating changes and capital improvement projects.

Previous Funding FY2023	FY 2024	FY 2025	FY 2026	FY 2027	Total FY 2024-2	027
JNT0001	Title: Operating Assis	stance	Recipient:	JAUNT, Inc.		
957	952	962	971	981	FTA 5307	3,866
2,455	2,641	2,667	2,694	2,721	FTA 5311	10,724
600	-	-	-	-	-	-
68	-	-	-	-	-	-
2,552	1,162	1,174	1,185	1,197	State	4,718
4,632	6,276	6,527	6,788	7,060	Local	26,651
590	396	297	309	321	Revenues	1,323
11,854	11,427	11,627	11,948	12,280	Total Funds:	47,281
	Funding FY2023 JNT0001 957 2,455 600 68 2,552 4,632 590	Funding FY2023         Title: Operating Assis           JNT0001         Title: Operating Assis           957         952           2,455         2,641           600         -           68         -           2,552         1,162           4,632         6,276           590         396	Funding FY2023         Title: Operating Assistance           JNT0001         Title: Operating Assistance           957         952         962           2,455         2,641         2,667           600         -         -           68         -         -           2,552         1,162         1,174           4,632         6,276         6,527           590         396         297	Funding FY2023         Title: Operating Assitance         Recipient:           JNT0001         Title: Operating Assitance         Recipient:           957         952         962         971           2,455         2,641         2,667         2,694           600         -         -         -           68         -         -         -           2,552         1,162         1,174         1,185           4,632         6,276         6,527         6,788           590         396         297         309	Funding FY2023         Title: Operating Assistance         Recipient:         JAUNT, Inc.           957         952         962         971         981           2,455         2,641         2,667         2,694         2,721           600         -         -         -         -           68         -         -         -         -           2,552         1,162         1,174         1,185         1,197           4,632         6,276         6,527         6,788         7,060           590         396         297         309         321	Funding FY2023         Funding         Instance         Recipient:         JAUNT, Inc.           JNT0001         Title: Operating Assistance         Recipient:         JAUNT, Inc.           957         952         962         971         981         FTA 5307           2,455         2,641         2,667         2,694         2,721         FTA 5311           600         -         -         -         -         -           68         -         -         -         -         -           2,552         1,162         1,174         1,185         1,197         State           4,632         6,276         6,527         6,788         7,060         Local           590         396         297         309         321         Revenues

<sup>&</sup>lt;sup>1</sup> This information is being left in the FY2024-2027 TIP for historical documentation. After the approval of the initial document, staff realized that inclusion of Jaunt's funding in the document was in error. The 5307 funding that Jaunt receives as a sub-recipient to Charlottesville Area Transit is reflected in Charlottesville Area Transit's Operating Assistance TIP block, and the rest of Jaunt's funding allocations were removed from the TIP at the January 24, 2024 Policy Board meeting.

	Previous Funding FY2023	FY 2024	FY 2025	FY 2026	FY 2027	Total FY 2024-2	027
TIP ID:	JNT0002	Title: Replacement R	olling Stock	Recipient:	JAUNT, Inc.		
FTA 5311	1,576	956	914	923	960	FTA 5311	3,754
FTA 5339	-	-	-	-	-	FTA 5339	-
Flexible STP	-	-	-	-	-	Flexible STP	-
State	520	315	302	305	317	State	1,238
Local	1,154	700	669	676	703	Local	2,748
Year Total:	3,250	1,971	1,885	1,904	1,980	Total Funds:	7,740
Description:		The CA-MPO Policy Board direct recipients of federal	•••		om the TIP on Janua	ary 24, 2024 due to the dete	ermination

	Previous Funding FY2023	FY 2024	FY 2025	FY 2026	FY 2027	Total FY 2024-2	027
TIP ID:	JNT0006	Title: ADP Hardware		Recipient:	JAUNT, Inc.		
FTA 5311	139	99	115	43	38	FTA 5311	295
Flexible STP	-	-	-	-	-	Flexible STP	
State	46	33	38	14	12	State	97
Local	102	72	84	32	28	Local	216
Year Total:	287	204	237	89	78	Total Funds:	608
Description:		The CA-MPO Policy Board direct recipients of federal	•••	d area.		ary 24, 2024 due to the dete	

	Previous Funding FY2023	FY 2024	FY 2025	FY 2026	FY 2027	Total FY 2024-20	)27
TIP ID:	JNT0009	Title: ADP Software		Recipient:	JAUNT, Inc.		
FTA 5311	-	320	455	27	11	FTA 5311	813
Flexible STP	-	-	-	-	-	Flexible STP	-
State	-	106	150	9	4	State	268
Local	-	234	333	20	8	Local	595
Year Total:	-	660	938	55	23	Total Funds:	1,676
Description:		The CA-MPO Policy Board direct recipients of federal	•••		om the TIP on Janu	ary 24, 2024 due to the dete	rmination

TIP ID:	JNT0012	Title: Rehab Renovat	ion Facility	Recipient:	JAUNT, Inc.		
FTA 5311	-	59	59	60	12	FTA 5311	189
Flexible STP	-	-	-	-	-	Flexible STP	-
State	-	19	20	20	4	State	62
Local	-	43	43	44	9	Local	138
Year Total:	-	121	122	123	24	Total Funds:	390
Description:	Various projects to improve the facility         Amendment #9: The CA-MPO Policy Board approved the removal of all Jaunt's projects from the TIP on January 24, 2024 due to the determination that they are not direct recipients of federal funding in the urbanized area.						

	Previous Funding FY2023	FY 2024	FY 2025	FY 2026	FY 2027	Total FY 2024-2	027
TIP ID:	JNT0013	Title:Spare Parts/ACM	/ Items	Recipient:	JAUNT, Inc.		
FTA 5311	-	14	31	32	33	FTA 5311	110
Flexible STP	-	-	-	-	-	Flexible STP	-
State	-	4	10	11	11	State	36
Local	-	10	22	23	24	Local	80
Year Total:	-	28	63	66	69	Total Funds:	226
Description:	n: Amendment #10: The CA-MPO Policy Board approved the removal of all Jaunt's projects from the TIP on January 24, 2024 due to the determined that they are not direct recipients of federal funding in the urbanized area.					terminati	

~~~~~~~~~~	Previous Funding FY2023	FY 2024	FY 2025	FY 2026	FY 2027	Total FY 2024-20	)27
TIP ID:	JNT0015	Title: Support Vehicle	S	Recipient:	JAUNT, Inc.		
FTA 5311	-	15	41	44	-	FTA 5311	99
Flexible STP	-	-	-	-	I	Flexible STP	
State	-	5	14	14	-	State	33
Local	-	11	30	32	-	Local	73
Year Total:	-	30	85	90		Total Funds	205
Description:		1: The CA-MPO Policy Boar direct recipients of federal	••	d area.		nuary 24, 2024 due to the de	

Appendix A. Projects by Grouping

This page is intentionally left blank

# Appendix A

#### Projects by Grouping

#### Charlottesville MPO

# Construction : Bridge Rehabilitation/Replacement/Reconstruction

	Syst	em UPC	Jurisdiction / Name / Descripti	on Street(Route)	Estimate
Miscellaneous	T19276	Culpeper District-wide	e 0000		\$0
		BRIDGE REHABILIT	ATION/REPLACEMENT		
Primary	110001	Albemarle County	CROZET A	/ENUE (0240)	\$2,331,560
		#SGR18VB - RT 240	CROZET AVE STR 589 OVER	LICKINGHOLE CREEK	
		FROM: 0.084 MI. Sou	th of Lickinghole Creek TO: 0.0	31 Mi. North of Lickinghole Creek (0.	1150 MI)
Secondary	110000	Albemarle County	FRAY'S MIL	L ROAD (0641)	\$1,912,044
		#SGR18VB - RT 641	FRAYS MILL RD STR 709 OV	ER MARSH RUN	
		FROM: 0.03 MI. FRO	M RTE. 743 TO: 2.37 MI. TO R	TE. 606	
Secondary	111378	Albemarle County	RED HILL R	OAD (0708)	\$5,381,222
		#SGR18VB - RT 708	RED HILL RD STRUCT 792 O	VER N.F. HARDWARE	
		FROM: 0.022 MI. E. o	of North Fork Hardware River	CO: 0.064 Mi. W. of Norht Fork Hardw	are River (0.0860 MI)
Construction : Brid	lge Rehabili	tation/Replacement/Re	econstruction Total		\$9,624,826

# Construction : Safety/ITS/Operational Improvements

	Syste	em UPC	Jurisdiction / Name / Description	Street(Route)	Estimate
Interstate	119329	Albemarle County	0064		\$183,000
		#I64CIP - CCTV Culp	eper District		
		FROM: WB 102.4 TO	: WB 102.4		
Interstate	119333	Culpeper District-wide	0064		\$1,000,000
		#I64CIP - CMS CULF	PEPER DISTRICT		
Interstate	119445	Statewide	0064		\$282,535
		#I64 CIP - CULPEPE	R DISTRICT SSP		
		FROM: Various TO: V	arious		
Interstate	119446	Statewide	0064		\$0
		164CIP - PUBLIC SAF	ETY ADVISORY POINTS INTEGRA	TIONS	
		FROM: various TO: va	arious		
Interstate	117790	Statewide	0081		\$382,000
		#ITTF21 STUDY OF /	ADVANCED TECHNOLOGIES -I-81		
		FROM: various TO: va	arious		
Interstate	118193	Statewide	0095		\$5,744,292
		#I95CIP CRO SSP FY	(23-26		
		FROM: 195 Various T	0: I-95 Various		
Interstate	119154	Statewide	0095		\$900,000
		#195CIP PUBLIC SER	VICE ADVISORY(PSAP) INTEGRAT	TIONS STATEWIDE	
		FROM: Various TO: V	/arious		
Interstate	119155	Statewide	0095		\$0
		#195CIP WORK ZONE	E DEMONSTRATION SAFETY GRAM	π	
		FROM: various TO: va	arious		

Appendix is for informational purposes only.

### Charlottesville MPO

	Syste	em UPC Jurisdiction / Name / Description Street(Route)	Estimate
Interstate	110551	Statewide 9999	\$307,192
		TRAFFIC VIDEO EXPANSION (PSAP) - STATEWIDE	
		FROM: Various TO: Various	
Interstate	110912	Statewide 9999	\$813,019
		Statewide Truck Parking Management System - Phase 1	
		FROM: Various TO: Various	
Interstate	111613	Statewide 9999	\$1,807,000
		STATEWIDE TRUCK PARKING MANAGEMENT SYSTEM - PHASE 2	
		FROM: Various TO: Various	
Interstate	111892	Statewide 9999	so
		ATMS - PHASE 1, 2, 3, 4	
		FROM: Various TO: Various	
Interstate	115854	Statewide 9999	SO
		#ITTF20 ARTERIAL OPERATIONS PROGRAM DASHBOARD	
		FROM: n/a TO: n/a	
Interstate	115856	Statewide 9999	\$1,950,000
interstate	110000	#ITTF20 PARKING DEMAND MANAGEMENT SYSTEM	\$1,000,000
		FROM: Various TO: Various	
Interstate	110107	Statewide 9999	\$1,500,000
Interstate	110107		\$1,500,000
		#ITTF22 OSPREY FIBER CONNECTIONS - STATEWIDE	
		FROM: Various TO: Various	
Interstate	119198	Statewide 9999	\$25,040
		#ITTF22 HIGH SPEED COMMUNICATIONS FOR SIGNALS (PHASE II)	
		FROM: Various TO: Varioyus	
Interstate	119199	Statewide 9999	\$500,000
		#ITTF22 STUDY FOR SMARTER LIGHTING INITIATIVE STATEWIDE	
		FROM: Various TO: Various	
Interstate	119332	Statewide 9999	\$300,000
		#ITTF22 DATA-DRIVEN MGMT PROGRAM FOR PAVEMENT MARKING	
		FROM: Various TO: Various	
Interstate	119379	Statewide 9999	\$0
		#ITTF22 CONNECTED WORK ZONES PROGRAM STATEWIDE	
		FROM: Various TO: Various	
Interstate	119401	Statewide 9999	\$250,000
		#ITTF22 PROJECT EVALUATIONS STATEWIDE	
		FROM: Various TO: Various	
Interstate	119402	Statewide 9999	\$1,030,000
		#ITTF22 INCIDENT RESPONSE OPTIMIZATION -STATEWIDE	
		FROM: Various TO: Various	
Interstate	119404	Statewide 9999	\$1,000,000
		#ITTF22 GUIDE LIGHTS FOR SPEED MANAGEMENT STATEWIDE	
		FROM: various TO: various	
Interstate	119406	Statewide 9999	\$0
		#ITTF22 AUTOMATED SPEED ENFORCEMENT PILOT STATEWIDE	
		FROM: Various TO: Various	

#### Construction : Safety/ITS/Operational Improvements

Charlottesville MPO

12/27/2019 9:52:28 AM

# Construction : Safety/ITS/Operational Improvements

	Syste	m UPC Jurisdiction / Name / Description Street(Route)	Estimate
Primary	111727	Albemarle County MONACAN TRAIL (0029)	\$2,080,207
		I-64 / ROUTE 29 INTERCHANGE IMPROVEMENTS	
		FROM: 0.22 MI NORTH OF ROUTE 1106 TO: 0.37 MI NORTH OF ROUTE 1106 (0.1500 MI)	
Primary	111813	Albemarle County ROUTE 29 (0029)	\$2,629,600
	;	#SMART18 - NB US 29 exit ramp to Fontaine Avenue	
		FROM: 0.29 MILES N. of I-64 WB BRIDGE TO: Fontaine Avenue (0.3500 MI)	
Primary	114299	Albemarle County SEMINOLE TRAIL (0029)	\$0
		ROUTE 29 AND WOODBROOK INTERSECTION MODIFICATION	
		FROM: Woodbrook Dr TO: Woodbrook Dr (0.0600 MI)	
Primary	114666	Albemarle County 0029	\$407,340
		PSAP - Pedestrian Facility Improvements in Albemarle County	
		FROM: Various Locations TO: Various Locations	
Primary	114401	Culpeper District-wide SEMINOLE TRAIL (0029)	\$600,000
		Signal Performance Metric - ATSC	
		FROM: Rte. 649 TO: Stone Ridge Drive	
Primary	111729	Albemarle County IVY ROAD (0250)	\$3,550,000
		ROUTE 250 / 240 / 680 ROUNDABOUT	
		FROM: INTERSECTION OF ROUTES 250 / 240 / 680 TO: INTERSECTION OF ROUTES 250 / 240 /	680
Primary	111814	Albemarle County RICHMOND ROAD (0250)	\$18,102,653
	-	#SMART18 - EXIT 124 (INTERSTATE 64)	
		FROM: 0.32 MILES E. FR-179 (HANSENS MTN ROAD) TO: 0.02 MILES W. FR-179 (HANSENS MT MI)	N ROAD) (0.3400
Primary	115477	Albemarle County RICHMOND ROAD (0250)	\$8,800,000
	;	#SMART20 - RTE. 250 & RTE. 20 INTERSECTION IMPROVEMENTS	
		FROM: 0.10 M. E. RTE. 20 TO: 0.10 M. W. RTE. 20 (0.2000 MI)	
Primary	115476	Charlottesville 5TH STREET (9999)	\$6,103,034
	-	#SMART20 - 5TH STREET SW CORRIDOR IMPROVEMENTS	
		FROM: RIDGE STREET TO: E. AT UNDIVIDED 5TH STREET	
Urban	109480	Charlottesville E. MARKET ST. / 9TH. ST. N.E. / E. HIGH ST. (0000)	\$7,157,000
	-	#HB2.FY17 EAST HIGH STREETSCAPE IMPROVEMENTS	
		FROM: INT. E. MARKET ST. / 7TH. ST. N.E. TO: E. HIGH ST. / LOCUST AVE. (0.3600 MI)	
Urban	109551	Charlottesville EMMET ST. N. (0000)	\$12,098,063
	-	#HB2.FY17 EMMET STREET CORRIDOR STREETSCAPE & INTERSECTIONS	
		FROM: IVY ROAD / UNIVERSITY AVENUE TO: ARLINGTON BOULEVARD (0.5500 MI)	
Urban		Charlottesville EMMET STREET (0029)	\$8,640,866
	:	#SMART18 - BARRACKS RD @ EMMET ST INTERSECTION	
		FROM: 0.08 MI S OF INT. BARRACKS ROAD TO: 0.01 MI N OF INT. BARRACKS ROAD (0.0900 N	11)
Urban		Charlottesville FONTAINE AVENUE (0000)	\$11,700,000
	;	#HB2.FY17 FONTAINE AVENUE STREETSCAPE IMPROVEMENTS	
		FROM: RAY C HUNT DRIVE TO: JEFFERSON PARK AVENUE (0.4300 MI)	
Urban		Charlottesville GRADY AVENUE (0250)	\$291,000
		10TH & GRADY AVENUE BIKE PED	,
		IUID & GRADT AVENUE DINE PED	

#### UPC Jurisdiction / Name / Description System Street(Route) Estimate Interstate 121564 Statewide 9999 \$350,000 #ITTF23 LEVERAGING CONNECTED CAR DATA FOR IMPROVED SAFETY FROM: Various TO: Various Interstate 121653 Statewide 9999 \$3.000.000 #ITTF23 - COOPERATIVE FREEWAY MANAGEMENT STUDY- NOVA/FRED FROM: Various TO: Various 121654 Statewide 9999 \$1,000,000 Interstate #ITTF23 OPERATIONALIZE TRAFFIC OPERATIONS SUPPORT CENTER FROM: Various TO: Various 0000 \$500,000 121655 Statewide Interstate #ITTF23 IMPLEMENT AI-BASED INTEGRATED SECURITY PREDICTION FROM: Various TO: Various 121666 Statewide 9999 \$500,000 Interstate #ITTF23 ITTF PROJECT EVALUATIONS FROM: Various TO: Various \$3,575,000 121667 Statewide 9999 Interstate #ITTF23 RM3P DEP Data Services FROM: Various TO: Various Interstate 121668 Statewide 9999 \$1,000,000 #ITTF23 REAL-TIME INFORMATION DISSEMINATION FOR CMVs FROM: Various TO: Various 0000 \$500,000 Interstate 121670 Statewide #ITTF23 ADVANCED ROAD WEATHER INFORMATION SYSTEMS STUDY FROM: VARIOUS TO: VARIOUS Interstate 121712 Statewide 9999 \$650,000 NETWORK OPERATIONS CENTER IMPLEMENTATION FROM: Various TO: Various Interstate 121776 Statewide 9999 \$1,000,000 HARD SHOULDER RUNNING FEASIBILITY STUDY-Technology component FROM: Various TO: Various 9999 \$5,000,000 Interstate 121822 Statewide #ITTF23 STATEWIDE FIBER NETWORK ENHANCEMENTS FROM: Various TO: Various VARIOUS (9999) \$500,000 Interstate 122048 Statewide #ITTF23 - RM3P EVALUATION FROM: various TO: various 0000 \$0 Miscellaneous T19275 Culpeper District-wide CN: SAFETY/ITS/OPERATIONAL/IMPROVEMENTS Miscellaneous 121537 Culpeper District-wide 9999 \$0 District-wide Flashing Yellow Arrows Installations FROM: VARIOUS TO: VARIOUS Miscellaneous 121643 Statewide 9999 \$1,000,000 #ITTF23 SMART INTERSECTIONS DEPLOYMENT SUPPORT FROM: Various TO: Various

	Syste	em UPC Jurisdiction / Name / Description Street(Route)	Estimate
Primary	111733	Albemarle County STONY POINT ROAD (0020)	\$4,207,346
		#SMART18 - ROUTE 20/649 INTERSECTION IMPROVEMENT	
		FROM: 0.119 MILE SOUTH OF RT. 649 TO: 0.058 MILE NORTH OF RT. 649 (0.3600 MI)	
Primary	118875	Albemarle County SCOTTSVILLE ROAD (0020)	\$10,271,103
		#SMART22 - RTE. 20/53 INTERSECTION IMPROVEMENTS	
		FROM: .025 MILES S. RTE 53 TO: 0.10 MILES N. RTE 53 (0.3500 MI)	
Primary	111727	Albemarle County MONACAN TRAIL (0029)	\$2,080,207
		I-84 / ROUTE 29 INTERCHANGE IMPROVEMENTS	
		FROM: 0.152 MILE SOUTH OF I-84 EB TO: 0.010 MILE SOUTH OF I-84 EB (0.1500 MI)	
Primary	111813	Albemarle County ROUTE 29 (0029)	\$2,621,469
		#SMART18 - NB US 29 exit ramp to Fontaine Avenue	
		FROM: .208 Miles South of Fontaine Ave TO: .057 Miles South of Fontaine Ave (0.3500 MI)	
Primary	114401	Albemarle County SEMINOLE TRAIL (0029)	\$600,000
		Signal Performance Metric - ATSC	
		FROM: Rte. 649 TO: Stone Ridge Drive	
Primary	118868	Albemarle County RTE. 29 BYPASS (0029)	\$13,440,08
		#SMART22 - US 29 AND FONTAINE AVE INTERCHANGE IMPROVEMENTS	
		FROM: S. FONTAINE INTERCHANGE RAMP TO: N. FONTAINE INTERCHANGE RAMP (0.7000 MI)	
rimary	118871	Albemarle County SEMINOLE TRAIL (0029)	\$3,524,11
		#SMART22 - RTE 29 SHARED USE PATH	
		FROM: CARRSBROOKE DR. TO: SEMINOLE LANE (0.5000 MI)	
Primary	118867	Charlottesville EMMET STREET (0029)	\$20,465,490
		#SMART22 - EMMET STREET MULTIMODAL PHASE II	
		FROM: ARLINGTON BLVD TO: BARRACKS ROAD (0.4500 MI)	
Primary	118880	Multi-jurisdictional: Charlottesville MPO SEMINOLE TRAIL (0029)	\$28,254,264
		#SMART22 - HYDRAULIC ROAD AND RTE. 29	
		FROM: ANGUS ROAD TO: 0.24 MI North of HYDRAULIC ROAD (0.5300 MI)	
Primary	111729	Albemarle County IVY ROAD (0250)	\$4,539,010
		ROUTE 250 / 240 / 680 ROUNDABOUT	
		FROM: INTERSECTION OF ROUTES 250 / 240 / 680 TO: INTERSECTION OF ROUTES 250 / 240 / 680	
Primary	111814	Albemarle County RICHMOND ROAD (0250)	\$18,102,653
		#SMART18 - EXIT 124 (INTERSTATE 64)	
		FROM: 0.337 MILE WEST OF I-84 WB TO: 0.321 MILE EAST OF I-84 WB (0.3400 MI)	
Primary	115477	Albemarle County RICHMOND ROAD (0250)	\$8,800,000
		#SMART20 - RTE. 250 & RTE. 20 INTERSECTION IMPROVEMENTS	
		FROM: 0.10 M. E. RTE. 20 TO: 0.10 M. W. RTE. 20 (0.2000 MI)	
Primary	118879	Albemarle County RICHMOND ROAD (0250)	\$5,939,56
		#SMART22 - RTE 250 EAST CORRIDOR IMPROVEMENTS	
		FROM: STONEY POINT ROAD TO: ROLKIN ROAD	
Primary	100548	Charlottesville MCINTIRE ROAD BUSINESS (0250)	\$1,039,517
-		Construct Multi-Use Path along McIntire Rd	
		FROM: Route 250 Bypass TO: Harris Street	
Secondary	118878	Albemarle County 5TH STREET EXTENDED (0631)	\$7,797,07
		#SMART22 - OLD LYNCHBURG RD/5TH ST EXT. INT IMPROVEMENTS	
		FROM: 0.25 MILES S. RTE 780 TO: 0.25 MILES N. RTE 780 (0.5000 MI)	

Construction : Safety/ITS/Operational Improvements

	Syste	m	UPC Jurisdiction / Nam	e / Description	Street(Route)	Estimate		
Secondary	118876	Albemarle Cour	ity	RIO ROAD (0631)		\$10,887,62		
		#SMART22 - RI	O ROAD &JOHN WARN	ER PARKWAY ROU	INDABOUT			
		FROM: 0.02 MI	LES N RTE. 631 TO: 0.0	2 MILES S. RTE 631	l			
Secondary	118877	Charlottesville		RIDGE STREET (99	999)	\$8,738,020		
		#SMART22 - RI	DGE STREET SAFETY	<b>MPROVEMENTS</b>				
		FROM: DIVIDE	D SECTION TO: MONTIO	CELLO AVE (0.2400	MI)			
Urban	115476	Charlottesville		5TH STREET (9999)	)	\$6,103,034		
		#SMART20 - 51	TH STREET SW CORRIE	OR IMPROVEMEN	TS			
		FROM: RIDGE	STREET TO: E. AT UND	IVIDED 5TH STREE	T			
Urban	109480	Charlottesville		E. MARKET ST. / 9T	TH. ST. N.E. / E. HIGH ST. (0000)	\$9,605,92		
		#HB2.FY17 EA	ST HIGH STREETSCAPI	E IMPROVEMENTS				
		FROM: 0.15 mil	e s south of Route 250 B	us TO: 0.72 mile sou	uth of Route 250 (0.3600 MI)			
Urban	109551	Charlottesville		EMMET ST. N. (000	0)	\$16,844,639		
	-	#HB2.FY17 EM	MET STREET CORRIDO	R STREETSCAPE	& INTERSECTIONS			
		FROM: 0.046 m	ile south of Ivy Road on I	Emmet Street TO: AF	RLINGTON BOULEVARD (0.5500 MI)			
Urban	111796	Charlottesville		EMMET STREET (0	029)	\$8,640,86		
		#SMART18 - BARRACKS RD @ EMMET ST INTERSECTION						
		FROM: 0.06 MI	S OF INT. BARRACKS F	ROAD TO: 0.08 MI N	N OF INT. BARRACKS ROAD (0.0900 MI)			
Urban	109484	Charlottesville		FONTAINE AVENUE	E (0000)	\$12,276,43		
		#HB2.FY17 FO	NTAINE AVENUE STRE	ETSCAPE IMPROVE	EMENTS			
		FROM: 0.03 mi	west of Westerly Avenue	TO: JEFFERSON P	ARK AVENUE (0.4300 MI)			
Urban	113916	Charlottesville		GRADY AVENUE (0	250)	\$291,000		
		10TH & GRADY	AVENUE BIKE PED					
		FROM: 0.04 EA	ST OF ROUTE 3423 TO	0.06 WEST OF RO	UTE 3423 (0.1000 MI)			
Urban	113861	Charlottesville		MADISON AVENUE	(0000)	\$222,05		
		WASHINGTON	PARK/MADISON AVEN	UE BICYCLE CONN	ECTOR TRAIL			
		FROM: PREST	ON AVENUE TO: ROSE	HILL DRIVE				
Urban	113917	Charlottesville		MONTICELLO AVEN	NUE (3402)	\$981,662		
		PEDESTRIAN I	MPROVEMENTS AT MC	NTICELLO AVE/2N	D			
		FROM: 0.028 m	i west of 2nd St SE TO: (	0.022 mi east of 2nd	St SE (0.0500 MI)			
Urban	113918	Charlottesville		PRESTON AVENUE	E (0250)	\$245,728		
		PEDESTRIAN I	MPROVEMENTS AT PR	ESTON AVE/HARRI	IS ST			
		FROM: 0.06 MI	EAST OF HARRIS STRE	EET TO: 0.04 MI WE	ST OF HARRIS STREET (0.1000 MI)			
Urban	113919	Charlottesville		RIDGE STREET (34	05)	\$265,230		
		PEDESTRIAN I	MPROVEMENTS AT RIC	GE/CHERRY				
		FROM: 0.07 MI	SOUTH OF ROUTE 340	0 TO: 0.03 MI NORT	TH OF ROUTE 3400 (0.1000 MI)			
onstruction : Safe	ety/ITS/Oper	rational Improve	ments Total			\$243,333,199		
Construction	: Transpo	ortation Alte	rnatives/Byway/No	n-Traditional				
	Syste	m	UPC Jurisdiction / Nam	e / Description	Street(Route)	Estimate		
Enhancement	111393	Charlottesville		EN17		\$419,500		

#### Construction : Safety/ITS/Operational Improvements

 System
 UPC Jurisdiction / Name / Description
 Street(Route)
 Estimate

 Enhancement
 111393
 Charlottesville
 EN17
 \$419,500

 Rugby Avenue
 Shared Use Path
 FROM: West McIntire Park TO: Sherwood Road
 Frage
 \$419,500

#### Construction : Transportation Alternatives/Byway/Non-Traditional

	Syst	em	UPC Jurisdiction / Name / Description	Street(Route)	Estimate
Enhancement	121656	Charlottesville	EN22		\$104,804
		CITY OF CHAR	LOTTESVILLE SRTS COORDINATOR	PROGRAM DEVELOPMENT	
		FROM: VARIO	IS TO: VARIOUS		
Miscellaneous	T19273	Culpeper Distri	t-wide 0000		\$0
		CN: TRANSPO	RTATION ENHANCEMENT/BYWAYS/	OTHER NON-TRADITIONAL	
Secondary	118870	Multi-jurisdiction	al: Charlottesville MPO 5TH STREET	(0631)	\$9,841,290
		#SMART22 - F	FTH STREET HUB AND TRAILS		
		FROM: 5th. St.	Station development TO: 5th St. Parki	ng Lot (0.2400 MI)	
Construction : Tra	nsportation	Alternatives/Byv	ay/Non-Traditional Total		\$10,365,594

#### Maintenance : Preventive Maintenance and System Preservation

	System	UPC Jurisdi	ction / Name / Description	Street(Route)	Estimate
Miscellaneous	T14710 Culpeper	District-wide	0000		\$49,752,817
	STIP-MN	Sulpeper: Preventiv	ve MN and System Preserv	ation	
Urban	118295 Charlottes	ville	DAIRY ROAD (	9999)	\$0
	#SGR21L	3 - DAIRY ROAD C	OVER RTE 250 BYPASS (F	ED ID 20073)	
	FROM: D/	IRY RD OVER RT	E. 250 BYPASS TO: DAIR	Y RD OVER RTE. 250 BYPASS	
Urban	118882 Charlottes	ville	RTE 250 BYPA	SS (0250)	\$0
	#SGR22L	- RTE 250 BYPA	SS - CITY OF CHARLOTTE	ESVILLE	
	FROM: FI	RE STATION TO: F	RUGBY AVE. (0.3400 MI)		
Maintenance : Pre	ventive Maintenance a	nd System Preserv	vation Total		\$49,752,817

#### Maintenance : Preventive Maintenance for Bridges

	System	UPC Jurisdi	ction / Name / Description	Street(Route)	Estimate	
Miscellaneous	T14709 Culpeper D	istrict-wide	0000		\$18,387,625	
	STIP-MN Culpeper: Preventive MN for Bridges					
Maintenance : Pre	ventive Maintenance for	r Bridges Total			\$18,387,625	

Maintenance : Preventive Maintenance for Bridges Total

#### Maintenance : Traffic and Safety Operations

	System	UPC Juri	sdiction / Name / Description	Street(Route)	Estimate
Miscellaneous	T14708 Culpeper Di	strict-wide	0000		\$8,237,514
STIP-MN Culpeper: Traffic and Safety Operations					
Maintenance : Tra	ffic and Safety Operation	ns Total			\$8,237,514
Charlottesville M	PO Total				\$339,701,575

# **Appendix B. Transit Asset Management**

# **Transit Asset Management Plans**

The National Transit Asset Management System Final Rule (49 U.S.C 625) specifies four performance measures, which apply to four TAM asset categories: equipment, rolling stock, infrastructure, and facilities. Figure 2 describes each of these measures.

Asset Category	Relevant Assets	Measure	Measure Type	Desired Direction
Equipment	Service support, maintenance, and other non-revenue vehicles	Percentage of vehicles that have met or exceeded their ULB	Age-based	Minimize percentage
Rolling Stock	Buses, vans, and sedans; light and heavy rail cars; commuter rail cars and locomotives; ferry boats	Percentage of revenue vehicles that have met or exceeded their ULB	Age-based	Minimize percentage
Infrastructure	Fixed guideway track	Percentage of track segments with performance (speed) restrictions, by mode	Performance- based	Minimize percentage
Facilities	Passenger stations, parking facilities, administration and maintenance facilities	Percentage of assets with condition rating lower than 3.0 on FTA TERM Scale	Condition- based	Minimize percentage

### Figure 2: TAM Performance Measures by Asset Category

FTA = Federal Transit Administration. TAM = Transit Asset Management. TERM = Transit Economic Requirements Model. ULB = Useful Life Benchmark.

Two definitions apply to these performance measures:

- **Useful Life Benchmark (ULB)**—"The expected lifecycle of a capital asset for a particular transit provider's operating environment, or the acceptable period of use in service for a particular transit provider's operating environment." For example, FTA's default ULB of a bus is 14 years.
- **FTA Transit Economic Requirements Model (TERM) Scale**—A rating system used in FTA's TERM to describe asset condition. The scale values are 1 (poor), 2 (marginal), 3 (adequate), 4 (good), and 5 (excellent).

The National Transit Asset Management System Final Rule (49 U.S.C. 625) requires that all transit agencies that receive federal financial assistance under 49 U.S.C. Chapter 53 and own, operate, or manage capital assets used in the provision of public transportation create a TAM plan. Agencies are required to fulfill this requirement through an individual or group plan. The TAM rule provides two tiers of requirements for transit agencies based on size and operating characteristics:

• A Tier I agency operates rail, OR has 101 vehicles or more all fixed route modes, OR has 101 vehicles or more in one non-fixed route mode.

• A Tier II agency is a subrecipient of FTA 5311 funds, OR is an American Indian Tribe, OR has 100 or less vehicles across all fixed route modes, OR has 100 vehicles or less in one non-fixed route mode.

The Department of Rail and Public Transportation (DRPT) is the sponsor for the Statewide Tier II Group Plan. The Charlottesville Albemarle MPO programs federal transportation funds for Charlottesville Area Transit and JAUNT. Charlottesville Area Transit and JAUNT are Tier II agencies participating in the DRPT sponsored group TAM Plan. The MPO has integrated the goals measures and targets described in the Federal Fiscal Year 2018 Group Transit Asset Management Plan and 2020 plan Addendum into the MPO's planning and programming process specific targets for the Tier II Group TAM Plan are included in the table below.

Asset Category - Performance Measure	Asset Class	2020 Target*
<b>Revenue Vehicles</b>		
	AB - Articulated Bus	15%
Age - % of revenue vehicles	BU - Bus	10%
within a particular asset	CU - Cutaway	10%
class that have met or	MB - Minibus	20%
exceeded their Useful Life	BR - Over-the-Road Bus	15%
Benchmark (ULB)	TB - Trolley Bus	10%
	VN - Van	25%
Equipment		
Age - % of vehicles that	Non-Revenue/Service Automobile	25%
have met or exceeded their	Trucks and other Rubber Tire Vehicles	25%
Useful Life Benchmark (ULB)		
Facilities		
Condition - % of facilities	Administrative and Maintenance Facility	10%
with a condition rating	Administrative Office	10%
below 3.0 on the FTA TERM Scale	Maintenance Facility	10%
	Passenger Facilities	10%

Table 3: TAM Targets for rolling stock and facilities: Percentage of Revenue Vehicles that have met or exceeded their ULB by Asset Type.

Additional information and guidance is available on FTAs Transit Asset Management website: https://www.transit.dot.gov/TAM

FTA TAM planning factsheet:

https://www.transit.dot.gov/sites/fta.dot.gov/files/docs/Planning%20for%20TAM%20fact%20sheet.pdf

# **Appendix C. Self-Certification Statement**



Charlottesville-Albemarle Metropolitan Planning Organization POB 1505, 401 E. Water St, Charlottesville, VA 22902 www.tjpdc.org (434) 979-7310 phone; (434) 979-1597 fax; info@tjpdc.org email

#### Metropolitan Transportation Planning Process Self-Certification Statement

In accordance with 23 CFR 450.336, the Virginia Department of Transportation and the Charlottesville-Albemarle Metropolitan Planning Organization for the City of Charlottesville and the urbanized area of Albemarle County hereby certify that the transportation planning process is addressing the major issues in the metropolitan planning area and is being conducted in accordance with all applicable requirements of:

- 23 U.S.C. 134 and 135, 49 U.S.C. 5303 and 5304, and this part; I.
- Title VI of the Civil Rights Act of 1964, as amended (42 U.S.C. 2000d-1) & 49 CFR Π. part 21;
- III. 49 U.S.C. 5332, prohibiting discrimination on the basis of race, color, creed, national origin, sex, or age in employment or business opportunity;
- IV. Section 1101(b) of the SAFETEA-LU (Pub. L. 109-59) and 49 CFR part 26 regarding the involvement of disadvantaged business enterprises in USDOT funded projects;
- 23 CFR part 230, regarding the implementation of an equal employment opportunity V. program on Federal and Federal-aid highway construction contracts;
- The provisions of the Americans with Disabilities Act of 1990 (42 U.S.C. 12101 et VI. seq.) and 49 CFR parts 27, 37 and 38;
- In States containing nonattainment and maintenance areas, sections 174 and 176 (c) VII. and (d) of the Clean Air Act, as amended (42 U.S.C. 7504, 7506 (c) and (d)) and 40 CFR part 93;
- The Older Americans Act, as amended (42 U.S.C. 6101), prohibiting discrimination VIII. on the basis of age in programs or activities receiving Federal financial assistance;
- IX. Section 324 of title 23 U.S.C., regarding the prohibition of discrimination based on gender; and
- Section 504 of the Rehabilitation Act of 1973 (29 U.S.C. 794) and 49 CFR part 27 Х. regarding discrimination against individuals with disabilities.

Charlottesville-Albemarle MPO

Signature Christine EB Printed Name Executive Divector Title

Virginia Department of Transportation

Signature

Sear Allion Printed Name

District Enjiner Title <u>S/24/2023</u> Date